Neighborhood Park Development Newport Hills SE 60th St.

NEWPORT HILLS SWIM AND TENNIS CLUB July 23, 2019

7:00-8:30 PM

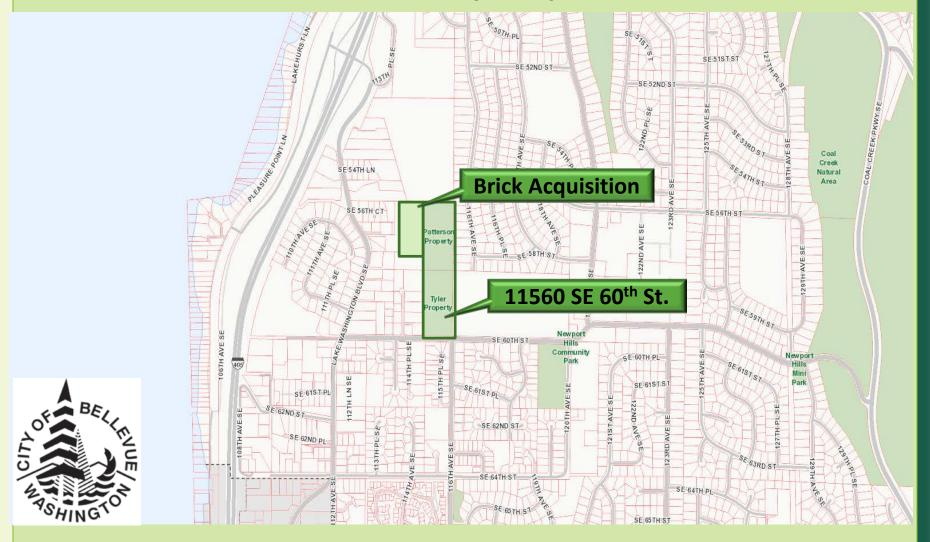


Meeting Agenda

- Welcome
- Project Overview & Site Location
- Park Plan Development
- Review Feedback from May Meeting
- Review Plan Alternatives
- Contact Info, Next Steps, Survey, Park Naming
- Breakout to Design Stations



Newport Hills Neighborhood Vicinity Map







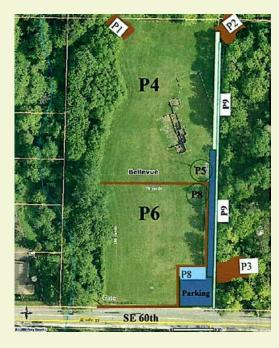
Newport Hills Subarea Park Locations



- Newcastle Beach Park
- Newport Hills Park
- Newport Hills Mini-Park (no amenities)

2012-2015 'Vision Planning'







Option 1

Option 2

Vision Plan

- 2015 Vision Plan used as starting point for current planning
- 2019 comments consistent with previous outreach
 - OLA most requested park amenity
 - Majority advocate shared use with non-OLA features

Outreach and Feedback Received

Since the May 21, 2019 Meeting

- 3,189 flyers mailed to Newport Hills Neighborhood residents
- Advertised on Parks & NHCC Websites, NextDoor, Gov alerts & door hangers (by NHCC)
- Attendance at May 21 meeting (~75)
- Comments received since May 21 meeting (55)

Park Amenities Suggested

Bold type are the most requested

- OLA (Off-leash Dog Area)
- Community Shelter & Gathering Area
- Children's Play Area
- Benches/Picnic Tables
- Loop Trail &Trail improvements/connections
- Open Lawn Area
- Sani-cans with enclosure
- Security Lighting

- Grills
- Berry Picking
- Grassy Hillside
- Adult exercise equipment
- Parking additions
- Crosswalk SE 60th
- Landscaping/Trees
- Public Art
- Drinking Fountain
- Enclosed Archery Range

OLA Features Suggested

- Fenced for security
- Water/dog wash
- Small/timid dog area
- Agility elements
- Shelter
- Open lawn (as-is)
- Benches/tables
- Airlock entry
- Information boards
- Drainage improvements
- Grading/terracing

Robinswood Park Off Leash Areas 1.25 acres & 0.5 acres




- Bellevue Population Approx. 150,000
- Currently one off-leach facility in Bellevue at Robinswood Park
- 9,595 licensed dogs in Bellevue (KC records 12/31/18)
- In 2009 the Park Board endorsed a study that recommended 4 OLA's be distributed geographically in Bellevue (downtown, central Bellevue, east Bellevue and south of I-90)


Elements Common to all Alternatives

- Fenced off-leash area (comparable in size to Robinswood off-leash)
- Common area open park space (separated from off-leash)
- Community shelter- gathering area
- Open Lawn Area
- Trail additions
- Shade Trees
- 116th pathway connection improvements
- Parking Improvements
- Crosswalk on SE 60th
- Frontage Improvements
- Sani-can w/ enclosure
- Trail-Ravine overlook

OLA amenities to consider







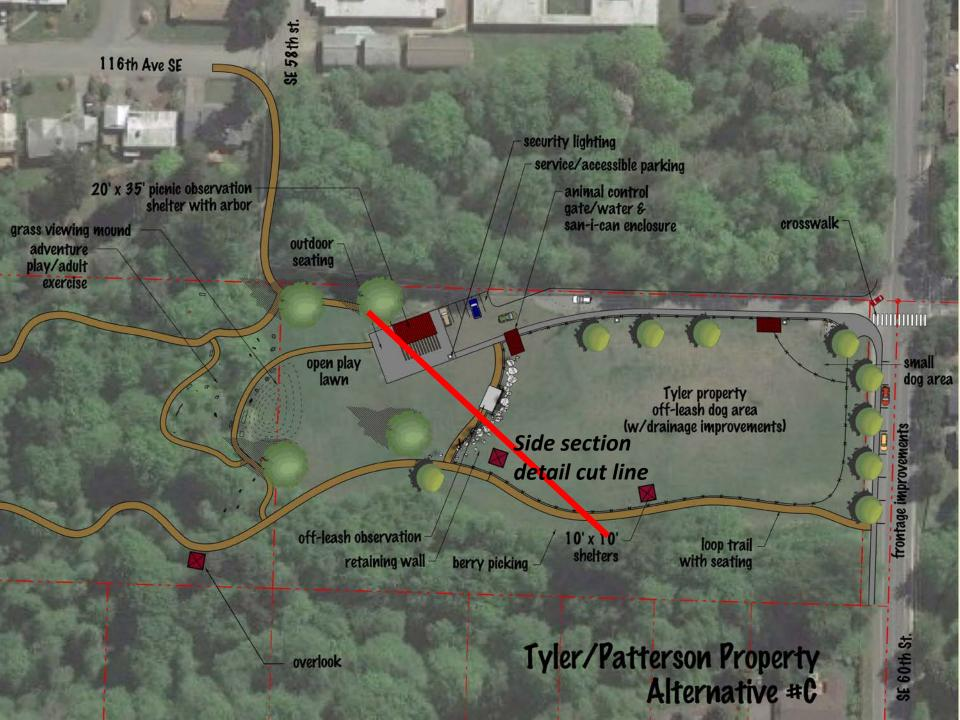




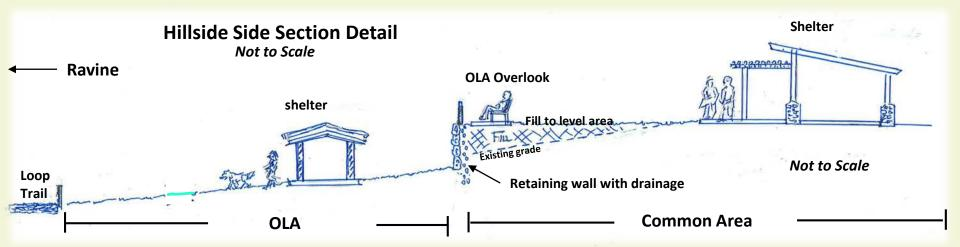








Side Section Detail- Alternative C- Overlook



Overlook feature

- Creates additional level common area
- Improves drainage in OLA
- Excess material could create hillside berm

Next Steps/Projected timeline

- Site survey and stream/slope delineation (complete)
- 1st public meeting 5/21 (complete)
- Public comments (complete)
- Develop plan alternatives (complete)
- 2nd public meeting 7/23 (tonight)
- Public comments & survey, July/August
- Park Board meeting 9/10 study session
- 3rd public meeting (Sept/Oct) present preferred plan
- Park Board meeting (Est. Oct) preferred plan/recommendation
- City Council meeting (Est. Nov) Present preferred park plan
- Design & permitting (Fall thru spring 2020)
- Public bid (Spring 2020)
- Construction (Summer thru end of 2020)

Bellevue Parks & Community Services

Questions or Comments

Attention: Scott Vander Hyden

450 110th Ave. NE Bellevue WA 98004

425.452.4169

Svanderhyden@bellevuewa.gov

Survey Monkey

Link will be Posted on Project website

Project Website

https://parks.bellevuewa.gov/NewportHillsPark

PowerPoint Presentations and Design Alternatives will be posted on project website

