# Neighborhood Park Development Bridle Trails

NE 24<sup>th</sup> St. Park Master Plan Meeting #2 May 10, 2012





### Agenda

**Project Overview** 

**Community Response, Comments and Survey Results** 

**NE 24<sup>th</sup> St Site Existing Conditions** 

**Opportunities & Constraints of the Site** 

**Master Plan Elements** 

**Contact Info & Next Steps** 


Questions, Answers, Comments and Idea Sharing




### Parks & Natural Areas Levy

### Neighborhood Park Development (\$5M) (\$2.5M for Bridle Trails Area)

Smaller-scale parks will be developed with amenities such as play equipment, open space, and trail connections. Proposed sites are along Lake Sammamish and in the Bridle Trail neighborhoods.





### **Planning Process**

- May 2009 thru 2010- BTCC & Public Outreach/Input & Project Research, Feasibility & Evaluation
- October 12, 2010- Parks/BTCC endorses and recommends to Council
- September 30, 2010- BTCC Ratifies recommendations
- November 22, 2010 Council authorizes property negotiation for recommended NE 24<sup>th</sup> St. property acquisition.
- January 31, 2011 –New park property acquisition
- Feb. 2012 –24<sup>th</sup> St. Park Master Plan process begins
- March 29, 2012- Kick-off 24th St. Master Plan Community Meeting

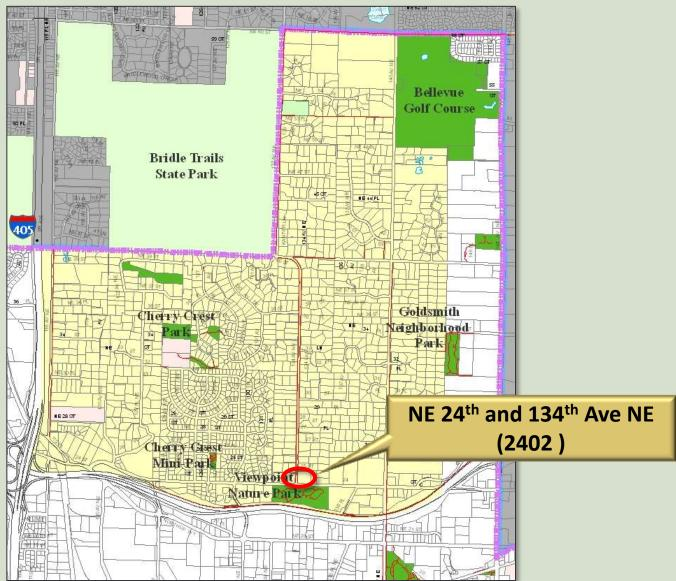
### **BTCC** Recommendations

Committing at least \$2.5 million voter approved Parks & Natural Areas Levy funds towards Neighborhood Park Development and Natural Areas in the Bridle Trails Neighborhood. The Preferred Neighborhood Park and Natural Area Development Projects, to the extent projects and development are feasible and can be Levy funded, are identified in preferred order:

- Obtain an agreement with the State of Washington to develop, operate and maintain the property at 5220 132<sup>nd</sup> Ave NE (aka Acheson property) as a public park- <u>Negotiations in progress</u>
- 2. Pursue acquisition of the property located at NE 24<sup>th</sup> and 134<sup>th</sup> Ave NE for the purposes of providing Park and Open Space- Purchase Complete
- Proceed to develop a Master Plan, with the Bridle Trails Neighborhood and with owners of contiguous property, for a neighborhood public park at 5220 132nd Ave NE
- 4. Proceed to develop a Master Plan, with the Bridle Trails Neighborhood and with owners of contiguous property for a neighborhood public park at NE 24<sup>th</sup> and 134<sup>th</sup> Ave NE
- 5. Develop a neighborhood public park at 5220 132<sup>nd</sup> Ave NE
- 6. Develop a neighborhood public park at NE 24th and 134th Ave NE



### **Bridle Trails Neighborhood**





**TOPOGRAPHIC SURVEY-2402** 134<sup>th</sup> Ave. NE

# Community response since 3/29 Public Meeting

### 28 residents attended 3/29 community meeting

- 4ea Comment Cards received at 3/29 meeting
- 12ea direct email comments since 3/29
- 66ea responses to website survey (questions 2-4)
- 34ea written responses (question 1) to website survey

## **City of Bellevue Parks On-line Survey 4/2-5/3**

#1- Please provide any suggestions, ideas, or comments regarding the programming or design elements for this new park.

Response: 34 comments

#2- Many Park uses and elements have been suggested for new park development in the Bridle Trails Neighborhood. Please rank the importance of the following park uses or elements, from very important to least important, that they be included at the new park to be located at NE 24th St/134th Ave NE?

Responses: 66 (see next slide)

#3- Are you a Bridle Trails Resident? Response: 66 yes 1 no

#4- Are you a Bellevue Resident? Response: 60 yes 7 no

## Neighborhood Park Element Suggestions from Question #2 website survey (66 responses)

<b>Most Important</b>	
1. Tree & Shrubs	57%
2. Open Space	45%
3. Play Area	37%
4. Parking	36%
5. Trails	34%
Averages Highest (S	<u>scale 0-5)</u>
1. Trees and Shrubs	4.0
1. Trees and Shrubs	4.0
<ol> <li>Trees and Shrubs</li> <li>Open Space</li> </ol>	4.0 3.83
<ol> <li>Trees and Shrubs</li> <li>Open Space</li> <li>Trails</li> </ol>	4.0 3.83 3.15

Least Important	
1. Hist/Cultr Pavillion	64%
2. Athletic Courts	44%
3. Off-Leach Dog	38%
4. Restrooms	35%
5. Lights	30%
Averages Lowest (Scale 0-5)	
Averages Lowest (So	cale 0-5)
Averages Lowest (So 1. Hist/Cultr Pavillion	cale 0-5) .77
1. Hist/Cultr Pavillion	.77
<ol> <li>Hist/Cultr Pavillion</li> <li>Athletic Courts</li> </ol>	.77 1.92

### Written Responses Overview Park Use and Elements

#### **Passive Use and Elements**

- Areas to rest and relax
- Trails
- Picnic Tables/benches
- Open Space-lawn/meadow
- Attractive Landscaping
- Flowering Trees
- Wildlife/Birdlife Habitat Enhancements (quail)
- Nature Park
- Water Feature

#### **Active Use and Elements**

- Play area/elements for children
- Lawn/open area for activities
- Off-Leach area for dogs
- Athletic Courts/Multi-use

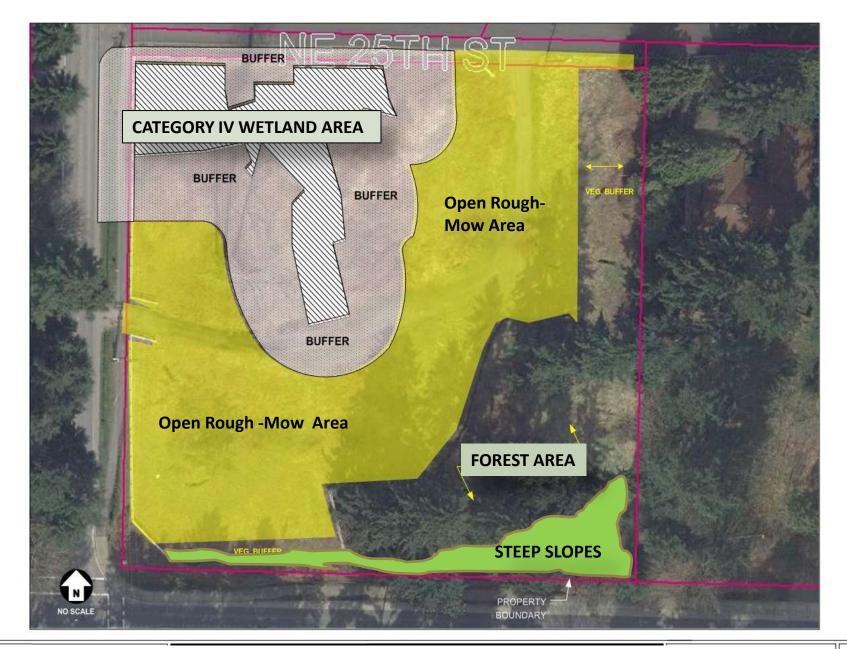
### Other park use suggestions

(two or less response suggestions for each)

- Adult Exercise equip/ Circuit
- Skatepark
- Synthetic Turf Field
- Volleyball Courts
- Pool
- Mini-golf
- Challenge course/climbing rocks
- Sand Arena
- Community Garden Space
- Art/Sculpture Park

#### Other comments, suggestions received

- Visibility into the park/safety concerns
- Parking considerations (both for and against)
- Lighting considerations (both for an against)
- Park should be equestrian friendly
- Ped Bridge connection over NE 24<sup>th</sup> to Viewpoint Park
- Close NE 24<sup>th</sup> St east of 134<sup>th</sup> & connect to Viewpoint Park
- Tree assessments on existing Cottonwoods
- Turn Viewpoint park into an off-leach dog park

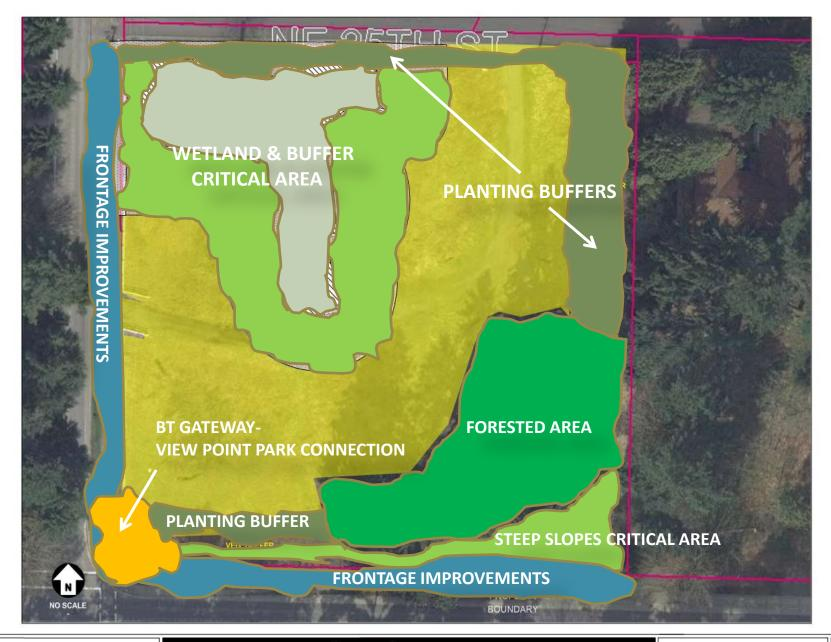






### **OPPORTUNITIES & CONSTRAINTS**

- Wetland (Class IV)- Wildlife Habitat, no development
- Wetland Buffer 40' Minimal or no development allowed in the buffer area (mitigation may be required), enhancement & interpretive opportunities
- Forested Area- Protect existing significant trees, wildlife habitat
- Slopes (some steep slopes over 40%)
- No current parking
- Connection to Viewpoint Park (pearls on a string)
- Approx. one acre of fairly level open and developable area
- Easily accessible
- BT Gateway location NE 24th/134<sup>th</sup> NE, high visibility
- No sewer or storm water infrastructure
- Water and power on site or at street





NE 24th C. /424th

**MASTER PLAN FOCUS AREAS** 

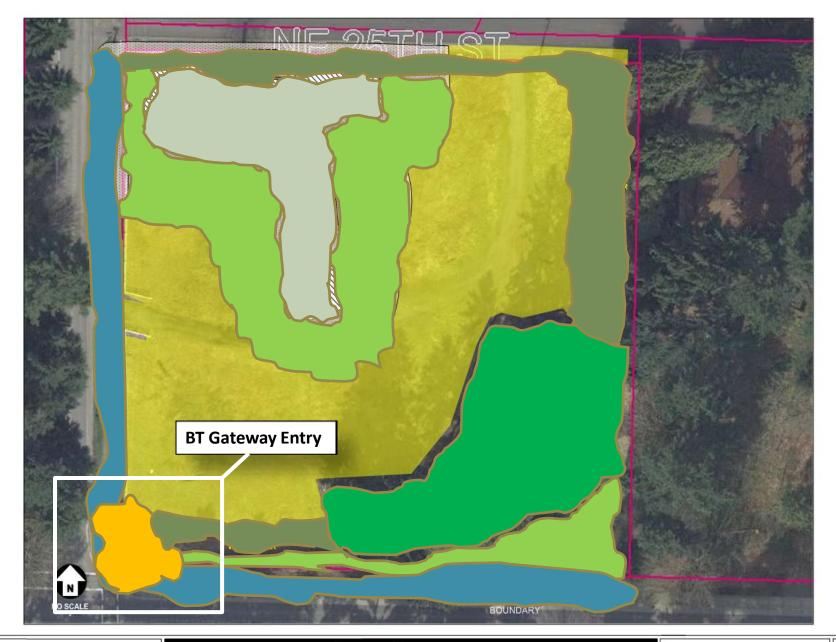
Sheet Title:

SITE PLAN

#### **MASTER PLAN FOCUS AREAS OBJECTIVES**

- ☐ Bridle Trails Gateway
- Enhancement of NE 24<sup>th</sup>/134<sup>th</sup> intersection
- Connection with Viewpoint Park
- Park Frontage Improvements
- Critical Area Preservation
- Remove invasive species
- Enhance wildlife habitat
- Interpretive opportunities


- **☐** Forested Area Enhancement
- Remove invasive plant species
- Enhance & restore understory
- ☐ Plant Buffer north/east/south park edges
- Work with park neighbors on buffering plan
- Plantings low water useenhance wildlife habitat






**Gateway and Connection to Viewpoint Park** 

### Bridle Trails Gateway and Connection w/ Viewpoint Park "Pearls on a String"



- Create and strengthen visual connection between parks
- Enhance SW corner of park property w/ landscaping
- Opportunity for a BT gateway landmark or structure


### **Viewpoint Park Trailhead Improvements**



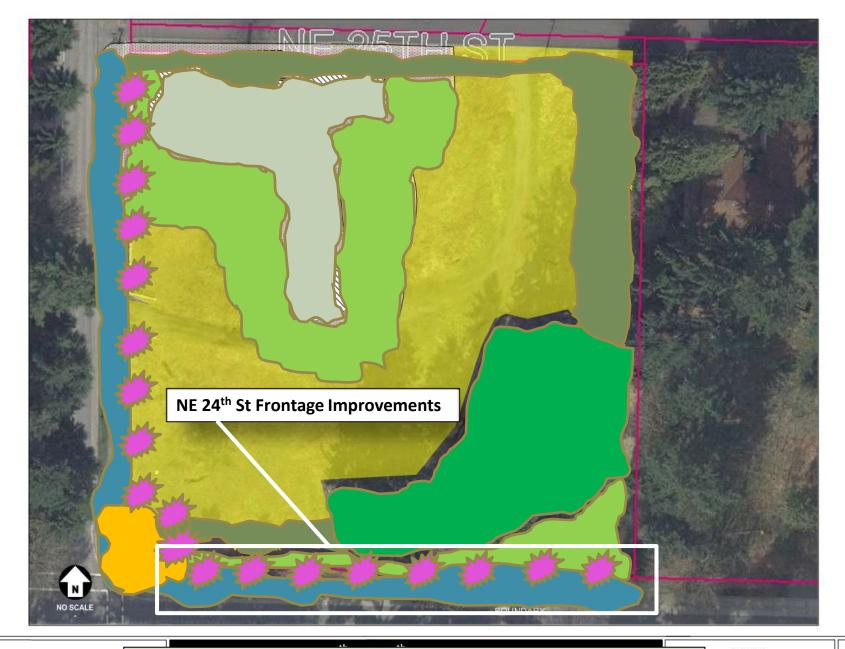


- Opportunity to formalize limited parking to service both sites
- Enhancement of Trailhead to strengthen park connections

### **Viewpoint Park Trailhead Improvements**









Sheet Title:

SITE PLAN

### Frontage Improvements NE 24th St.

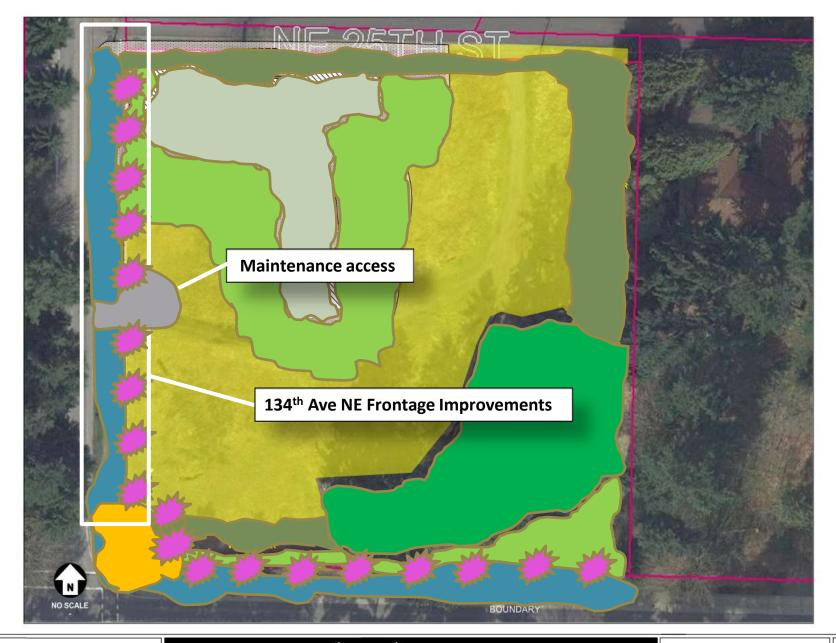


Frontage looking East along NE 24th





- Remove and replace existing fences along NE 24th
- Remove invasive species/re-plant using low water use varieties
- Plant flowering trees and landscaping along frontage slope





134<sup>th</sup> Ave NE Frontage Improvements

PLAN

### Frontage Improvements 134<sup>th</sup> Ave NE



Park Frontage looking North along 134th



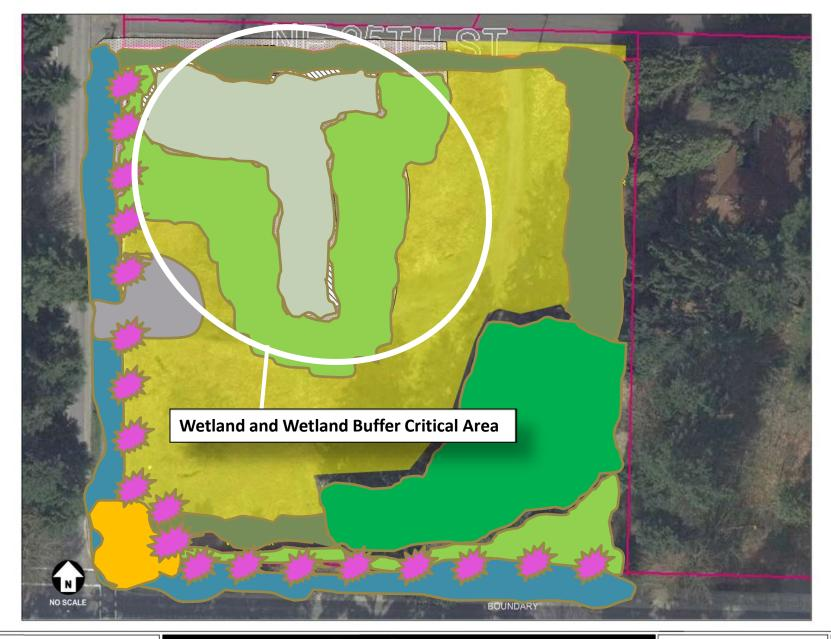


- Drainage/Stormwater Improvements (utility requirements)
- Pedestrian access improvements at 24<sup>th</sup>/134<sup>th</sup> intersection
- Pathway/parking improvements (transportation requirements)
- Preserve existing path surfacing
- Plant flowering trees and landscaping along street frontage





- Enhance landscaping and public access to park
- Provide maintenance access (truck and trailer)
- Opportunity for limited public parking (2 spaces)





**Wetland and Buffer Enhancements** 

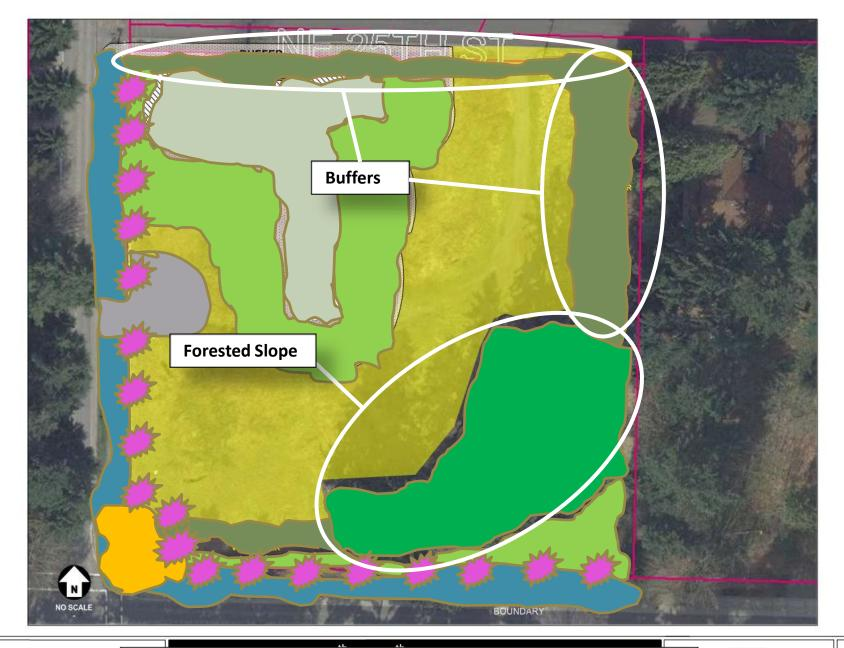
Sheet Title:

SITE PLAN

### **Wetland and Wetland Buffer Enhancements**



- Remove invasive species
- Enhance wildlife habitat
- Interpretive opportunities






**Forested Slope and Buffer Areas** 

Sheet Title:

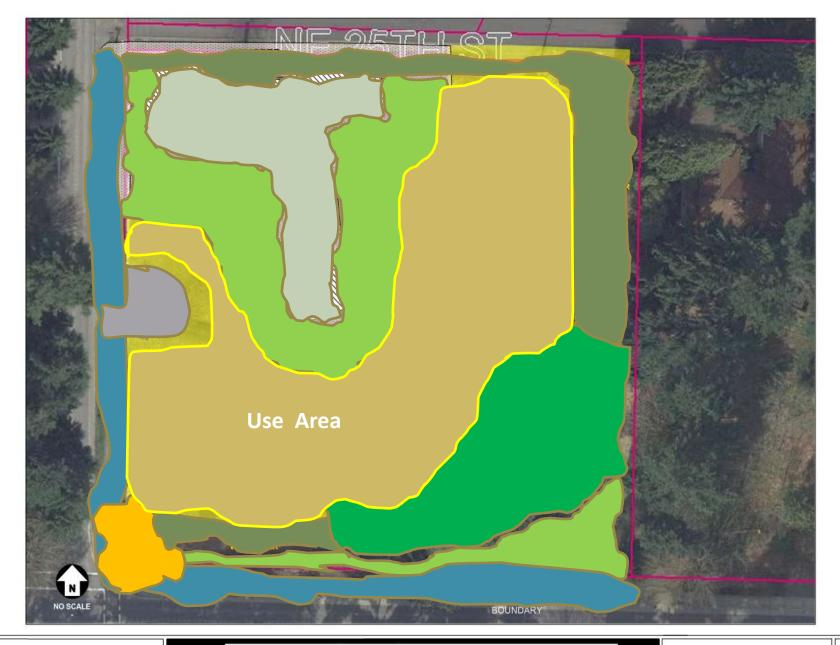
SITE PLAN

### Park Edge Buffers & Forested-Slope Area Enhancements

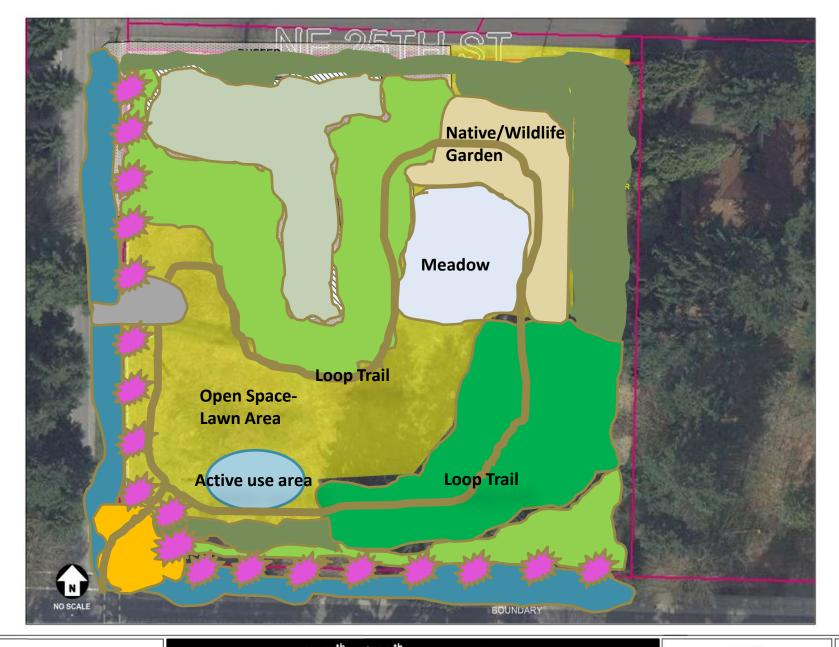




- Preserve significant conifers
- Remove invasive plant species
- Enhance & restore understory
- Work with neighbors to provide park buffers









**Concept for Discussion- Use area** 

Sheet Title:

SITE PLAN

### Trails, Meadow, and Open Lawn Space



- Open Lawn/Meadow area for both active and passive uses
- Maintained year around
- Trails w/ surfacing (pervious surfacing recommended)

### **Trees & Shrubs-Landscaping**





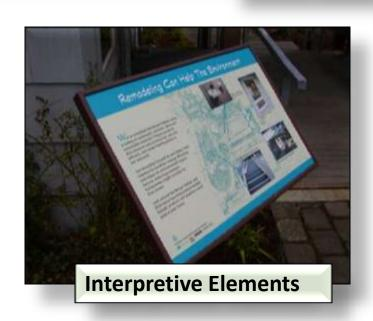
- Predominantly 'low water use' and native plantings
- Wildlife habitat enhancement opportunities
- Irrigation system recommended

### **Amenities**





- Trash Receptacles
- Interpretive Elements
- Drinking Fountain
- Benches
- Picnic Tables
- Bike Rack
- Horse hitching rail



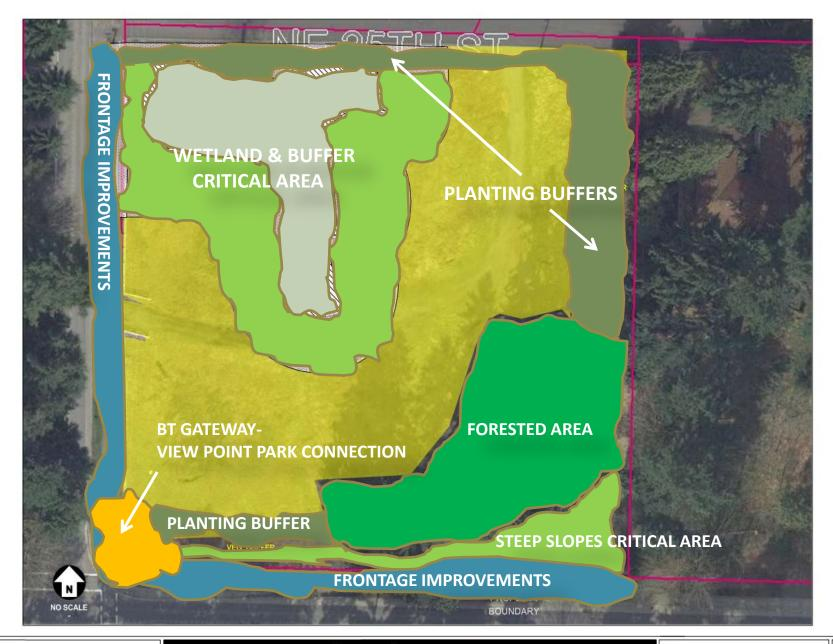
### Active Area – Natural/Adventure Play Elements














NE 24th C. /424th

**MASTER PLAN FOCUS AREAS** 

Sheet Title:

SITE PLAN





**Concept for Discussion- Use area** 


Sheet Title:

SITE PLAN

### **Next Steps:**

Public meeting #3 @ June 14 North Bellevue Community Center 7-8:30PM

- Develop Master Plan alternatives based on feedback received from March 29 and May 10 community meetings
- Present alternatives for group discussion for development of a final Master Plan recommendation





### **Opportunities for Feedback & Contact Information**

#### **Bellevue Parks & Community Services**

Attn. Scott Vander Hyden 450 110<sup>th</sup> Ave. NE Bellevue Wa 98004 425.452.4169 Svanderhyden@bellevuewa.gov

#### **Project Website**

http://bellevuewa.gov/bridle\_trails\_levy.htm

http://www.bridletrailscommunity.org





# Questions, Comments & Idea Sharing

