

Neighborhood Enhancement Program

Council Study Session July 13, 2015

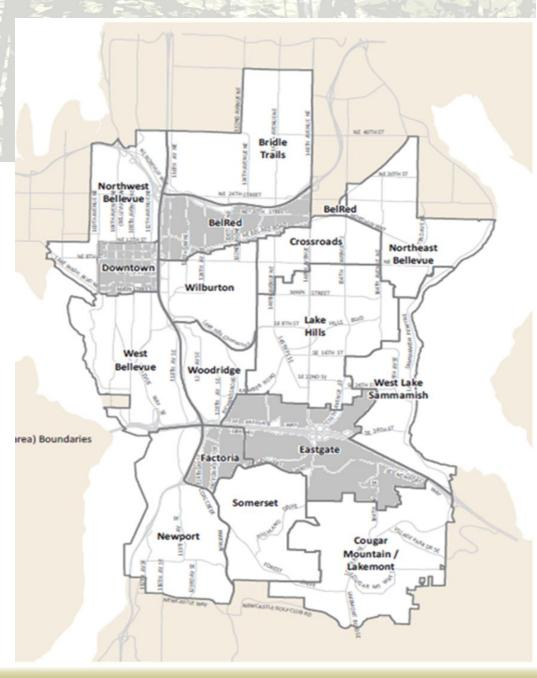


Guiding Principles

- Enhance Neighborhood Character
- Engage Neighborhood Leadership
- Democratic Process for Community Driven Investment
- Identify Opportunities for Maximizing Public Benefit
- Adequate Resources for Small-Scale Neighborhood Improvements (\$5 M over 7 years).
- Near Term Completion

New Map

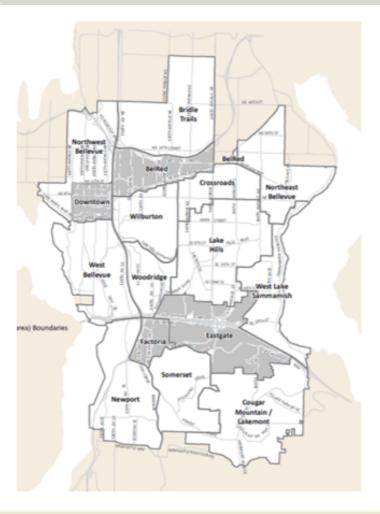
- Use new subarea boundaries consistent with Comprehensive Plan update
- 14 neighborhood areas (Downtown/BelRed and Eastgate/Factoria combined.)
- 2 areas per year
- Rotate a 7-year cycle Aligns with CIP



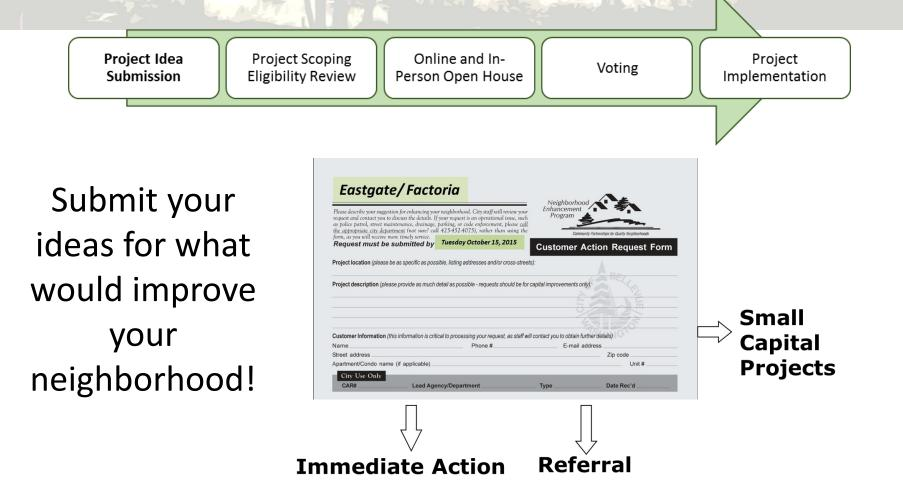
Area Allocations

				Estimated
		Pct. of	Al	location by
Neighborhood	Households	Total		Household
Bridle Trails	4,770	9%	\$	370,351
Cougar Mountain/Lakemont	3,944	7%	\$	306,235
Crossroads	5,655	10%	\$	439,067
Downtown/BelRed	6,327	11%	\$	491,216
Eastgate/Factoria	3,778	7%	\$	293,289
Lake Hills	6,552	12%	\$	508,671
Newport	3,645	7%	\$	282,976
Northeast Bellevue	3,963	7%	\$	307,671
Northwest Bellevue	4,057	7%	\$	315,011
Somerset	2,798	5%	\$	217,233
West Bellevue	3,787	7%	\$	294,004
West Lake Sammamish	2,316	4%	\$	179,810
Wilburton	1,719	3%	\$	133,441
Woodridge	2,074	4%	\$	161,022
Total	55,385	100%	\$	4,300,000
Sources: Ving County Assessor Hou	cina Unite II C /	Concus Ru		. Amorican

Sources: King County Assessor Housing Units, U.S. Census Bureau, American Community Survey 2009-2013 block group estimates of occupancy rate and average household size from tables 25002 and 25010.



NEP Process



NEP Potential Project Ideas

Proj	ject 1	Гуре
-		

Art elements

- Crosswalk improvements
- Farm stands
- Major trail and board walk
- connections
- Neighborhood Sidewalk Segments
- Neighborhood streetlighting
- Neighborhood-wide traffic
- improvement, including traffic
- calming elements
- Picnic shelters
- Play structures
- Trail bridges
- And your idea....



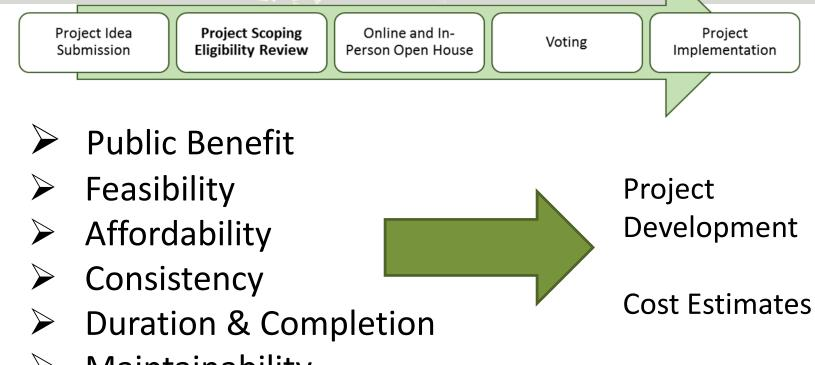








Project Scoping & Eligibility



Maintainability

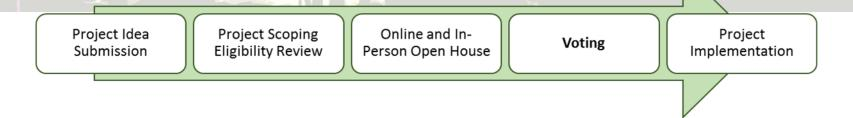
Online and In-Person Open House



- Detail about top NEP project submissions
- Understand the NEP process
- Questions and concerns
- Launch Area Voting

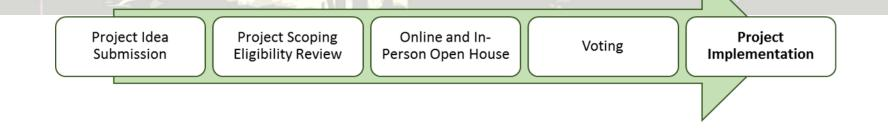






- One ballot per household
- Rank top 3 priorities
- Priorities are weighted
 - 1st = 3 points 2nd = 2 points 3rd = 1 point

Implementation



- Project Manager assigned to project
- Local outreach effort
- Project complete within 3-5 years

NEP Rotation Cycle

NEP Citywide Rotation¹

2015-16Eastgate/Factoria and Cougar Mountain/Lakemont2017West Lake Sammamish and NE Bellevue2018Bridle Trails and Northwest Bellevue2019Downtown/BelRed and Lake Hills2020Crossroads and Wilburton2021West Bellevue and Woodridge2022Newport and Somerset

¹ Order of NEP cycle resumes rotation through neighborhood areas where the previous NEP program left off.





Mike McCormick Huentelman Neighborhood Outreach Manager 425-452-4089

Ying Carlson Community Relations Coordinator 425-452-4342

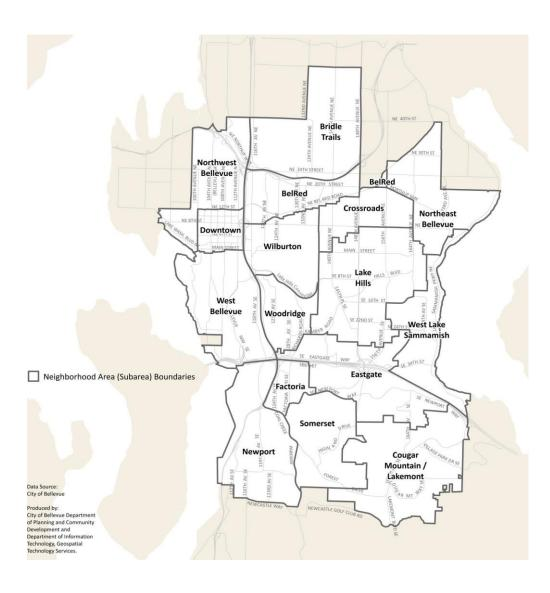


Neighborhood Enhancement Program 2.0



Neighborhoods Element

- Neighborhood engagement with the city shapes city planning...and determines how to preserve and develop distinct neighborhood character across the city.
- Distinct neighborhood character enhances the quality of life for the entire city.
- ...the Neighborhood Plan provides policies that encourage neighborhoods to:
 - preserve and develop distinct neighborhood character
 - engage locally on neighborhood enhancement projects, and
 - improve communication with the city on sharing priorities, opportunities and concerns.
- The Neighborhoods Element provides policies to periodically update the neighborhood area (subarea) plans as conditions warrant...





Help map walking-biking hot spots in Bellevue

Join with Bellevue's Pedestrian and Bicycle Implementation Initiative, to provide input that helps the city identify locations where you have noticed hazardous conditions or behavior. Take the wiki map survey, http://www.bellevuewa.gov/pedbikeinitiative.htm

The survey will run through September and most of October.



Public Hearing on future park, recreation and open space needs in Bellevue

Thu, Sep 10, 6:00 PM Bellevue City Hall

The Parks & Community Services Board is hosting a public hearing on future park, recreation and open space needs in Bellevue.

Email comments before the meeting date to <u>cparker@bellevuewa.gov</u>



Did you know?

Utilities has four lines of businesses:

• Drinking Water, Wastewater, Storm and Surface Water, and Solid Waste.





Critical services that are largely unseen:

• There are 620 miles of water main pipes, 650 miles of wastewater pipes, and 19,000+ public storm drains in Bellevue.





Looking ahead:

- Bellevue is still asking for voluntary water curtailment from businesses and residents.
- Renewal and Replacement Fund: Much of Bellevue's 1,500 miles of water, wastewater, and storm and surface water pipeline is well past midlife. Utilities is strategically targeting Infrastructure in most need of repair.
- Call us when you see a problem. Utilities has a 24-hour hotline: 425-452-7840.
- Storm season is coming. Adopt your local drain by volunteering to keep it clear and prevent neighborhood flooding.



Neighborhood Public Art Program

Current Projects:

- Newport Hills (completion later this month!)
- Lake Hills Pole Art
- Lattawood Park Public Art

Key Details:

- The Bellevue Arts Commission directs staff on project location
- Community identifies themes and a panel made up of a majority of community members, professional artists and an arts commissioner selects the artist
- Artist works with the panel and the community to refine the design of the artwork prior to fabrication
- Budgets typically are between \$75,000-150,000









The program provides matching grants of up to \$10,000 per project for small-scale neighborhood improvements.

For every dollar awarded by the city, the neighborhood provides an equal or greater match consisting of money, professional services, materials and/or volunteer labor. Neighborhood entry signs & gateway treatment

