East Main Citizen Advisory Committee

Transportation/Access

March 10, 2015



Goals/Outcome

- Provide CAC members with a summary of existing conditions and future plans
- Discuss implications of light rail in the station area on non-motorized and vehicular networks
- CAC to provide direction to staff & consultants in developing ideas to address pedestrian & bicycle circulation as well as vehicular traffic issues (access, parking, cut-through traffic). Strategies to be refined by staff and by CAC at following meeting.

Station Area Planning addresses how the future station will be integrated into the surrounding neighborhood (Addressing construction issues are not the charge of the CAC)



Non-Motorized Access and Circulation



Outline

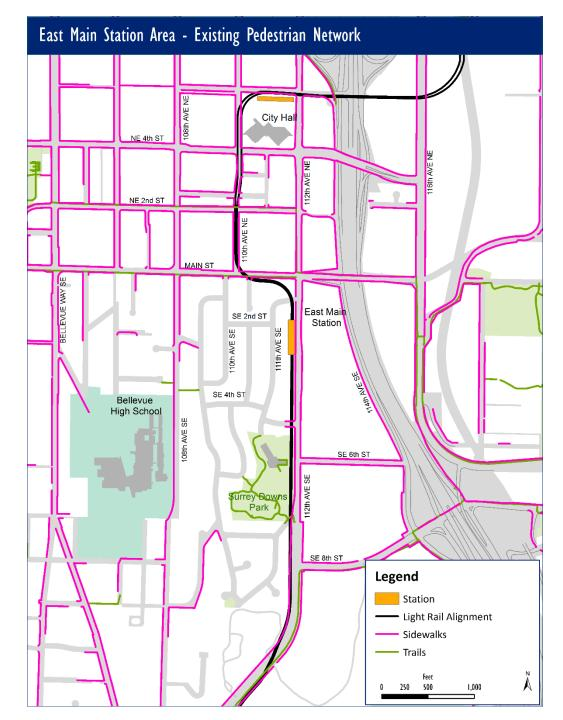
- Context
 - Existing Pedestrian and Bicycle Facilities
 - Existing Walkshed
- Planned Changes
 - Planned Pedestrian and Bicycle Projects
 - Future Walkshed
- Discussion
 - What we've heard
 - New ideas?



Existing Conditions

Pedestrian Network

- Sidewalks
- Trails

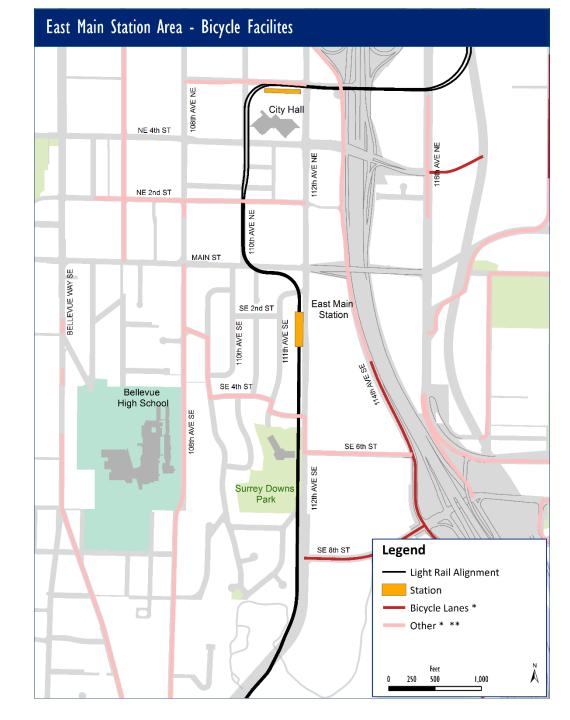




Existing Conditions

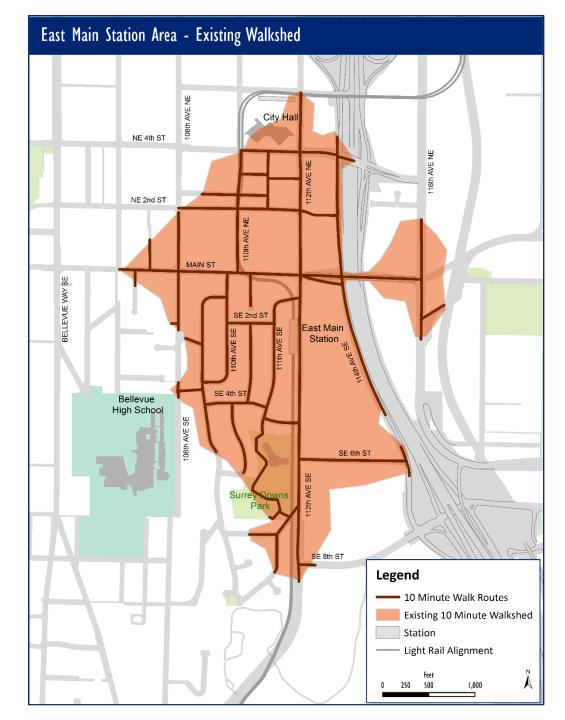
Bicycle Network

- Bicycle lanes
 - May only be one side of the street
- Other Bicycle Facilities
 - May include bicycle routes, shared roadways, wide shoulder



Existing Walkshed

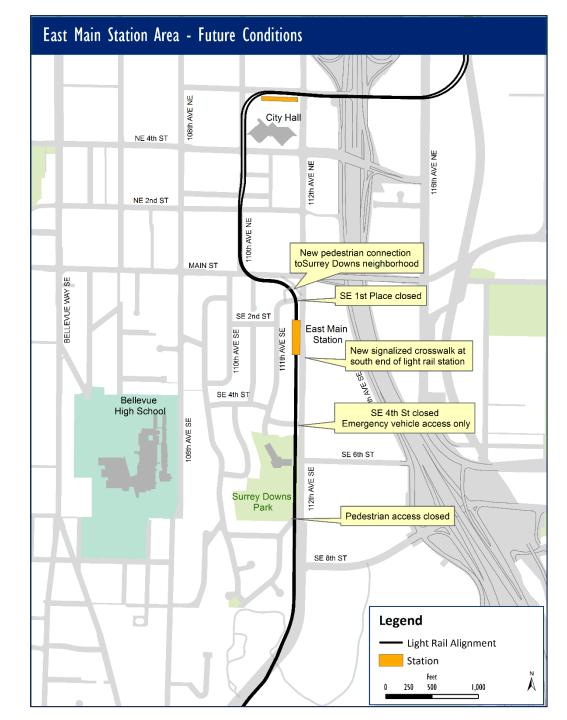
Areas that can be reached within a 10 minute walk from the East Main light rail station site





Future Conditions

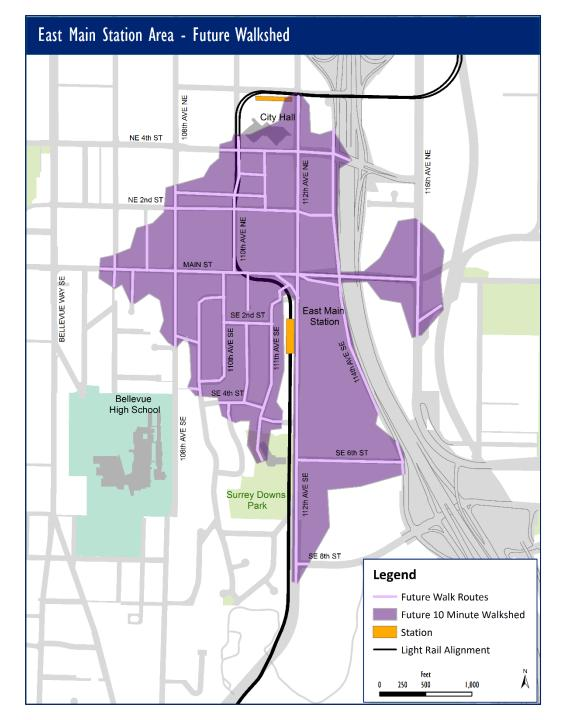
Access changes





Future Walkshed

Areas that can be reached within a 10 minute walk from the East Main light rail station after construction SE 1st Place and SE 4th St closed

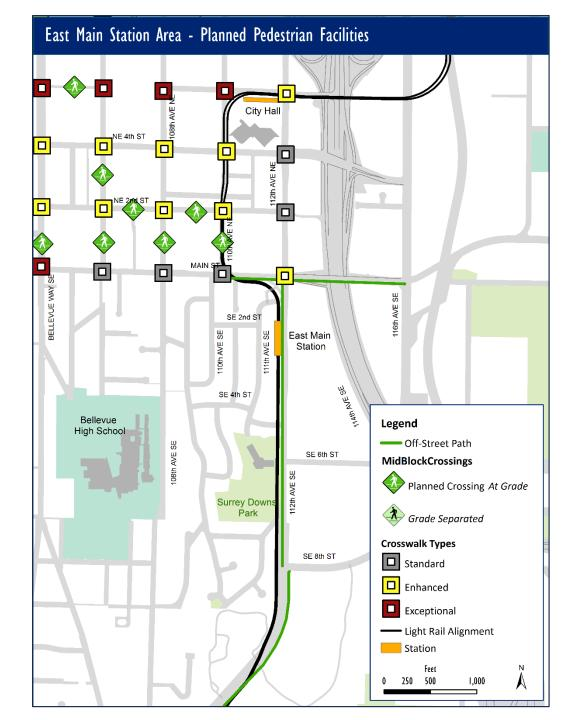




Future Conditions

Pedestrian Network

Planned
 Improvements





Future Conditions

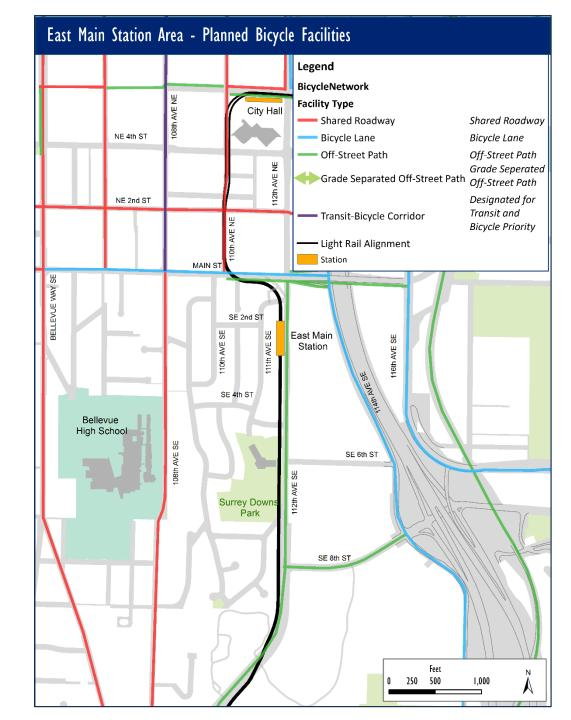
EAST MAIN

STATION

Bicycle Network

 Planned Improvements

STATIONAREA



Discussion:

- Current Connections:
 - What we've heard so far
 - Anything to add?
- How/where can Non-motorized connections be improved?
- Anything we've missed?



Vehicular Access and Circulation



Goals/Outcome

- Provide CAC members with a summary of existing conditions and future plans
- Discuss implications of light rail in the station area on non-motorized and vehicular networks
- CAC to provide direction to staff & consultants in developing ideas to address pedestrian & bicycle circulation as well as vehicular traffic issues (access, parking, cut-through traffic). Strategies to be refined by staff and by CAC at following meeting.



Discussion Outline

- Context Existing Conditions
- What will be changing
- Existing City strategies
- What we've already heard
- Discussion/Poll
- What potential strategies will we be exploring?
- Brainstorming what would CAC members want to see analyzed?



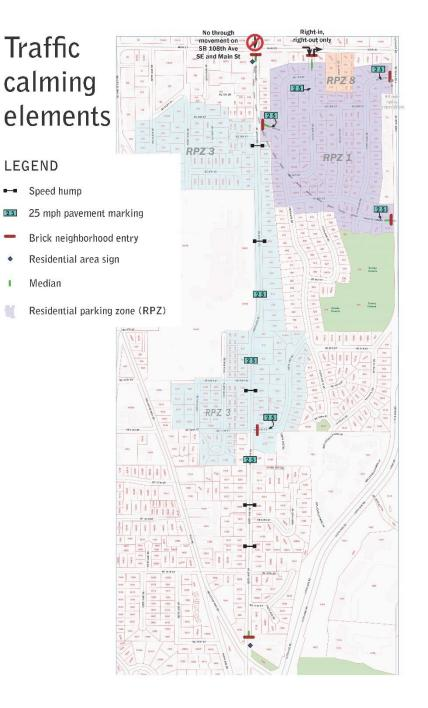
Context

- Existing Conditions
- Neighborhood access changes
- Future Redevelopment?
- CIP projects
- Construction mitigation



Existing Strategies

- Parking
- Traffic
 - Traffic Calming
 - Traffic
 Reduction



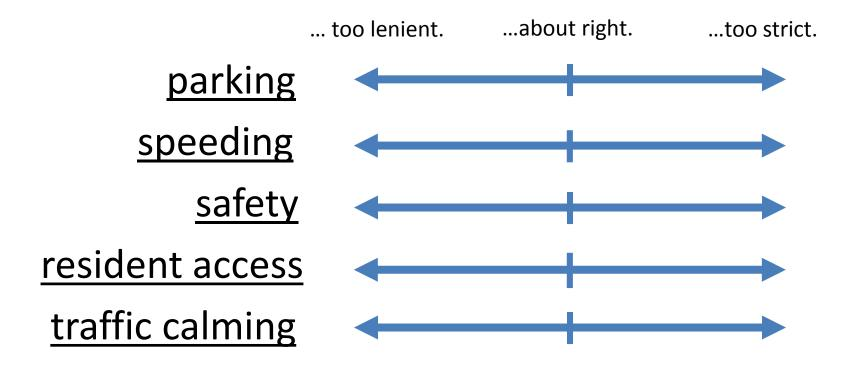


What we've heard

- Visioning workshop
- Previous comments



Discussion: Within the station area I'm worried that _____ measures are ...



Q: Which of the above are you most worried about when East Link opens? _____

STATIONARE

Finding the Right Balance

- What is the right balance? It depends on...
 - Perspective
 - Expectations
 - Needs
- What are the trade-offs?
 - Access vs restrictions
- So what is the take away?
 - There is no one "right" solution
 - Some issues do not have a technical solution
 - Not everyone will be 100% happy



What new ideas will we be exploring?

- Parking: would additional RPZ strategies be helpful?
- Resident access: Can improvements be made to ease neighborhood access without encouraging cutthrough traffic?
- Traffic calming: Are other strategies needed to address speeding or safety issues?
- Traffic restrictions: Are there different strategies to protect neighborhood from cutthrough traffic?
- Other?



Goals/Outcome

- Provide CAC members with a summary of existing conditions and future plans
- Discuss implications of light rail in the station area on non-motorized and vehicular networks
- CAC to provide direction to staff & consultants in developing ideas to address pedestrian & bicycle circulation as well as vehicular traffic issues (access, parking, cut-through traffic). Strategies to be refined by staff and by CAC at following meeting.

Station Area Planning addresses how the future station will be integrated into the surrounding neighborhood (Addressing construction issues are not the charge of the CAC)



Next Steps:

- Staff and Consultants analyze ideas
- Summarize what we've heard
 - Provide visual summary of comments/ideas
- Review and refine pedestrian and bicycle connections to station for public comment (April 14th CAC meeting)
- Refine ideas for vehicular access, traffic calming, cut-through traffic and parking (April 14th CAC meeting)

