

# Traffic Analysis Report 2024-010

NE 36th Street south of NE 39th Street

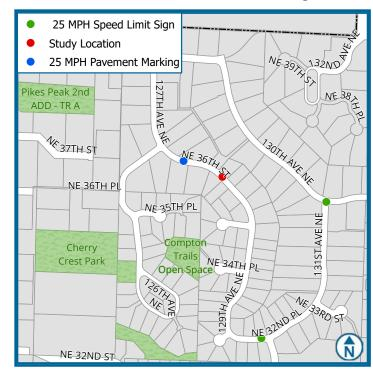


August 2024

Thank you for contacting the City of Bellevue with your concerns about vehicle speeds on NE 36th Street.

After conducting a field review and speed and volume studies at the requested location, we have compiled the data and our recommendations into this Traffic Analysis Report.

Please review the summary of findings and our recommendations on the next pages.



You specifically were concerned about vehicle speeds speeds on NE 36th Street south of NE 39th Street.

## Our findings include:

■ NE 36th Street has a 25 MPH pavement marking to notify motorists of the 25 MPH speed limit. When considering a street for traffic calming measures such as the installation of speed humps, we look at a series of roadway characteristics including vehicle speeds, traffic volumes, reported collisions, proximity to schools, and walkability. These

- characteristics are analyzed to determine the location's ranking amongst other candidate locations. Every two years, staff review the list of candidate locations and their ranking to select the projects that will move forward depending on available funding. We have added NE 36th Street to the list for consideration.
- We recommend you utilize our yard signs or radar dolly to help encourage motorists to respect the speed limit. We encourage you to speak with your neighbors about the included education program recommendations. If you and your neighbors would like to move forward with these programs, please contact me at <a href="mailto:lpavletich@bellevuewa.gov">lpavletich@bellevuewa.gov</a> or at 425-452-4636.

# Summary of Findings

Below is a summary of the data we collected on NE 36th Street south of NE 39th Street from 6/25/24-7/1/24.



#### **Road Characteristics**

NE 36th Street is a residential street approximately 30 ft wide. There is no sidewalk on either side of the street.



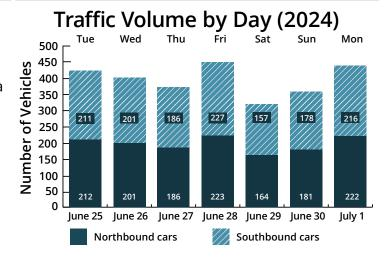
#### **Residential Street**

NE 36th Street is a residential street in Bridal Trails with a speed limit of 25 mph.



## **Daily Traffic**

The mid-week daily average traffic on NE 36th Street is 400 cars per day. Mid-week average includes data between Tuesday and Thursday for both directions of travel.

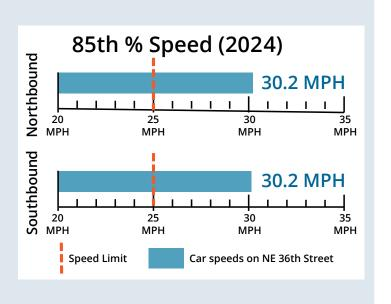




## **Speed Study**

When measuring vehicle speed, we use a metric called the 85th percentile speed. This speed, shown to the right, represents the speed at which 85% of all vehicles recorded are traveling at or below during our speed study.

NE 36th Street had an 85th percentile speed of 30.2 MPH in the eastbound and 30.2 MPH in the westbound direction.





### **Collision History**

A three-year collision study was conducted on 127th Avenue NE/NE 36th Street between NE 39th Street and NE 35th Place.

**FINDINGS:** There were no reported collisions.

# Summary of Recommendations

Below are our recommendations for NE 36th Street based on the field reviews, data collection, and analysis. More detail on these recommendations are outlined in the Residential Traffic Guidebook (BellevueWA.gov/ResidentialTrafficGuidebook). By educating the community and encouraging safe driving, we can begin to change driver behavior and reduce vehicle speeds.







## Traffic Safety Yard Signs







We have yard signs available in four different messages: Drive Like You Live Here, Eyes On the Road, Slow Down/Kids Live Here, and Slow Down/Set the Pace. If you would like to order any of these signs, please submit this form <a href="MellevueWA.gov/YardSigns">BellevueWA.gov/YardSigns</a> indicating which two signs you would like to request. Staff may contact you to coordinate delivery and installation.



## **Radar Dolly**





You can borrow and place a radar dolly on your street for up to two weeks. This unit gives motorists feedback on the speed at which they are driving on a digital reader board, encouraging them to obey the speed limit. Should you like to borrow the radar dolly, please sign up on <a href="MellevueWA.gov/RadarDolly">BellevueWA.gov/RadarDolly</a>. Once we receive a request, city staff will contact you to make arrangements for both the dropoff and pick-up of the radar dolly at your home.



### Traffic Enforcement





The Transportation Department works closely with the Bellevue Police Department to enforce speed limits and other traffic laws in neighborhoods. Using key traffic data provided by Transportation staff, officers focus their scheduled patrols on the times and places where speeding most often occurs. Typically, targeted enforcement occurs during a one-week timeframe. Enforcement is also available by request. To request enforcement, go to <a href="BellevueWA.gov/tsr">BellevueWA.gov/tsr</a> or call 425-577-5656.



# Vision Zero



Bellevue's Vision
Zero initiative
reflects the city's
commitment to
reduce traffic
deaths and serious

injury collisions on city streets to zero by the year 2030. In 2015, the city council passed a resolution providing a framework to achieve this goal. It states "the life, safety and health of residents, employees and visitors to Bellevue is the city council's highest priority."

By participating in one of the recommendations, previous page, you are helping the City of Bellevue in our efforts to make our streets safer for everyone.

# **More Information**

Find out more about these recommendations in our Residential Traffic Guidebook or by visiting the Neighborhood Traffic Safety Services website.

#### **GUIDEBOOK:**

BellevueWA.gov/ResidentialTrafficGuideBook

#### **WEBSITE:**

BellevueWA.gov/NTSS

## **Contact Information**

Neighborhood Traffic Safety Services Transportation Department City of Bellevue

425-452-6457

bellevuentss@bellevuewa.gov

BellevueWA.gov/NTSS

