

Ashwood Park Master Plan Update

bellevuewa.gov/ashwood-master-plan

Community Meeting | December 4, 2024

Welcome

- This meeting is being recorded
 - Closed Caption is turned on for all who would like to use that feature
 - All attendees are on mute
- If you need assistance with audio or video, please put a message in the Q&A
- If you are dialing in by phone you can participate during the Question-and-Answer session by pressing *9 to raise your hand. When called on, press *6 to unmute

Welcome Cont.

- Find the Question & Answer (Q&A) feature!
 That's the way to ask questions and make comments
 - If you see a question that you also wanted to ask, click on the thumbs-up icon to "upvote" the question



Welcome Cont.

- We are expecting a large number of attendees, to avoid confusion, all are on mute.
- We will gather questions throughout the webinar using the Q&A feature and will answer them together after the presentation. To keep us on time, we will consolidate similar questions
- The Chat feature is read only, look there for additional notes from the park team!

AGENDA

Project Overview

Community Feedback

Updated and refined Alternative Plans

Next Steps

Question and Answers

Project Review

Ashwood Park



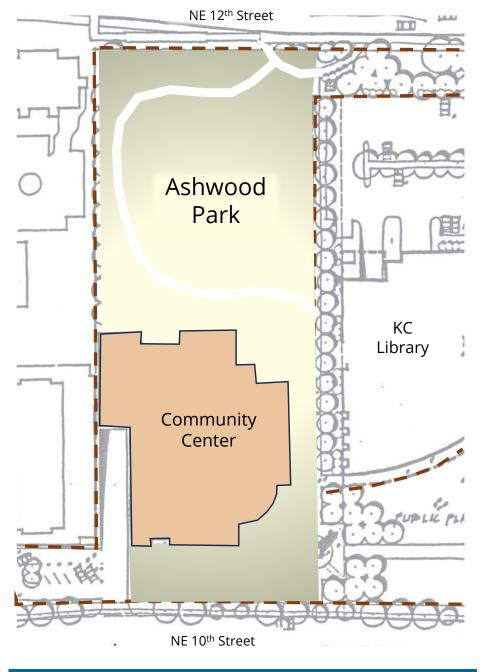
Timeline



Ashwood Park

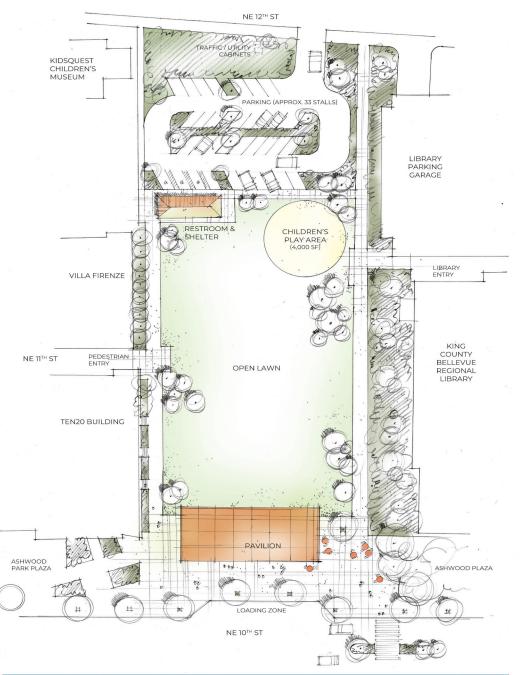
Ashwood Park Site Plan

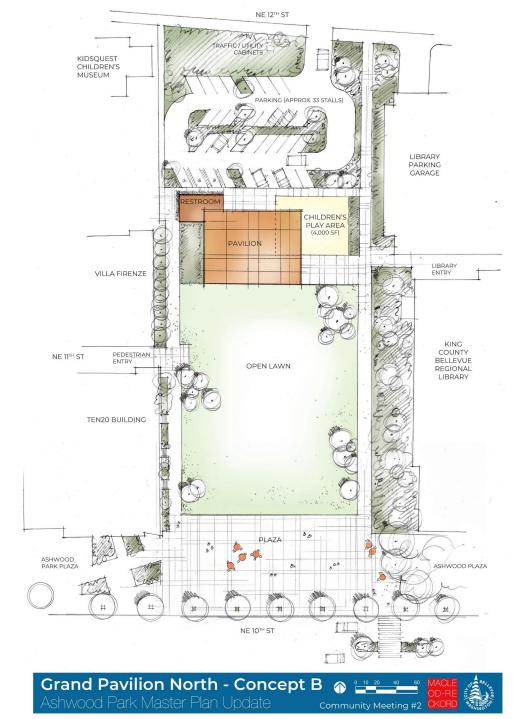
Adopted by City Council December 1990 Resolution No. 5338



Ashwood Park Site Plan 1990 Adopted Resolution No. 5338

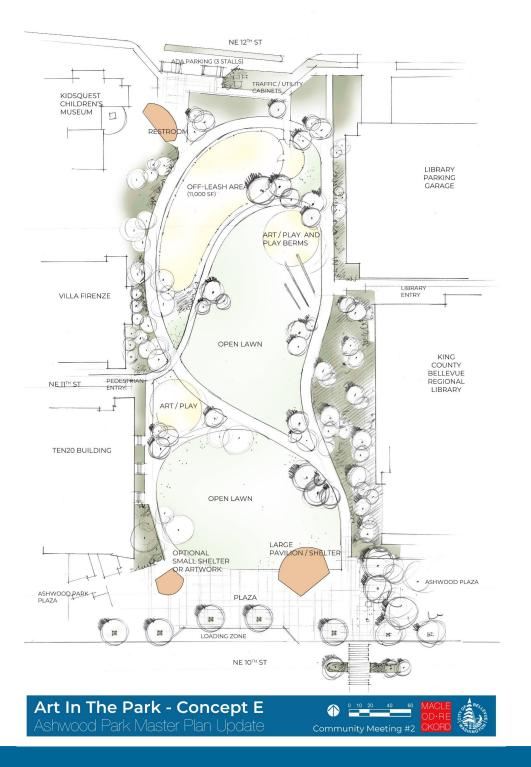
Review of Plan Concepts

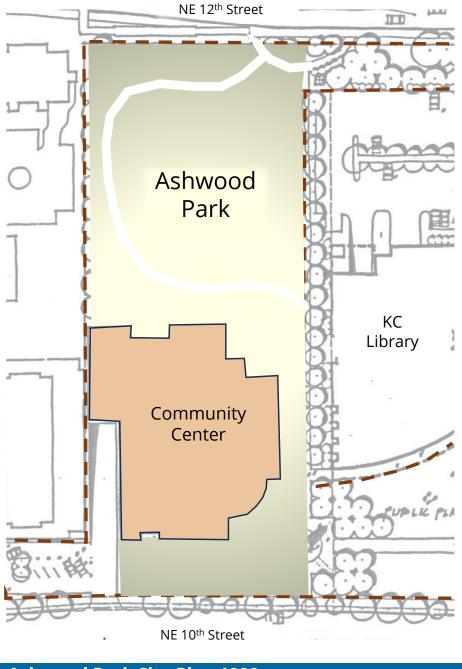








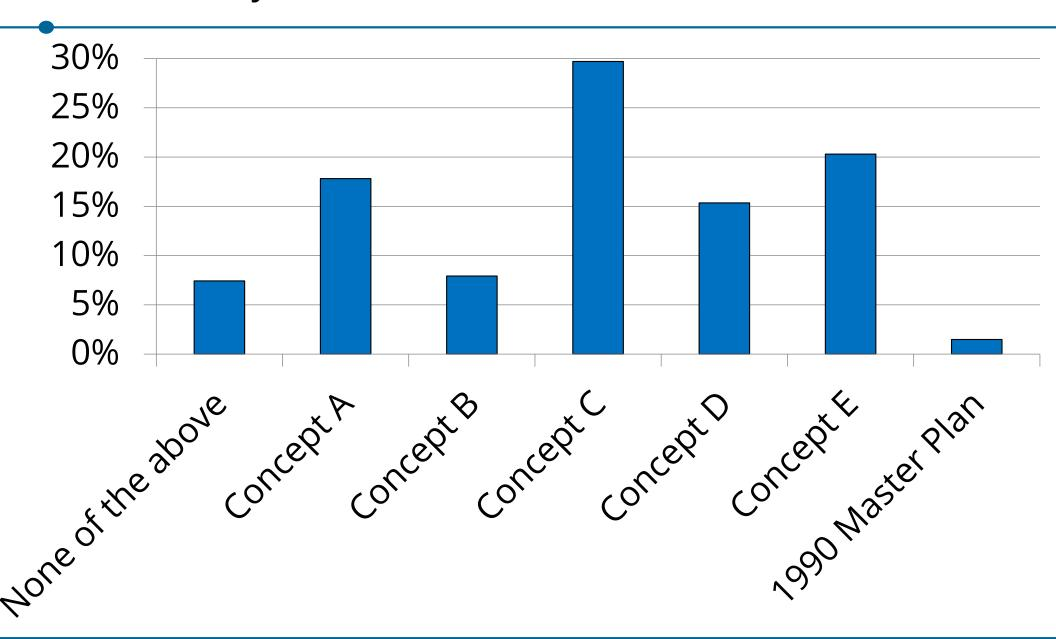




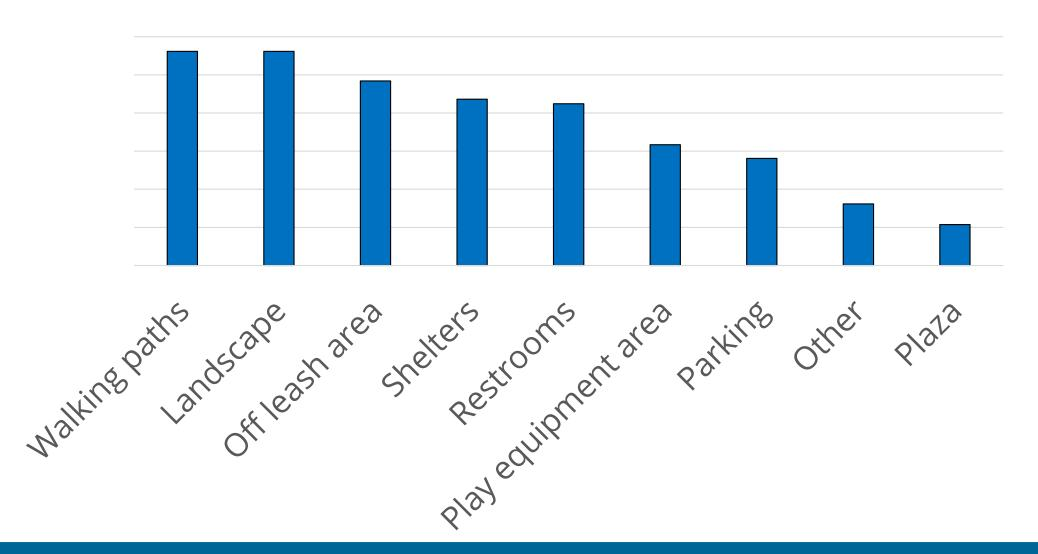
Ashwood Park Site Plan 1990 Adopted Resolution No. 5338

Ashwood Survey #2 Results

Which plan is closest to representing the type of park amenities you would like to see?

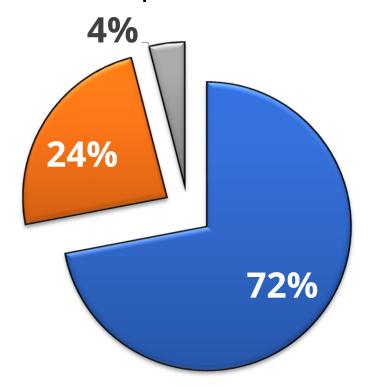


Preferred Park Amenities



Design Balance

- 1) Have we found a good balance between open/green space and hardscape?
- 2) Have we found a good balance between park open/green space and park amenities?



Yes, a good balance ■ No – too many park amenities ■ No – too few park amenities

Alternative Plans

Alternatives

- Adopted 1990 Master Plan
- 2 Alternatives
 - Based on public input, City program needs, operations
- Themes / Character
 - Evokes aesthetic and functional differences
- Comparison Matrix
 - Quantitative comparison



Adopted 1990 Master Plan



Recognized MP until a new one is adopted

Considered one of the Alternatives from which to choose

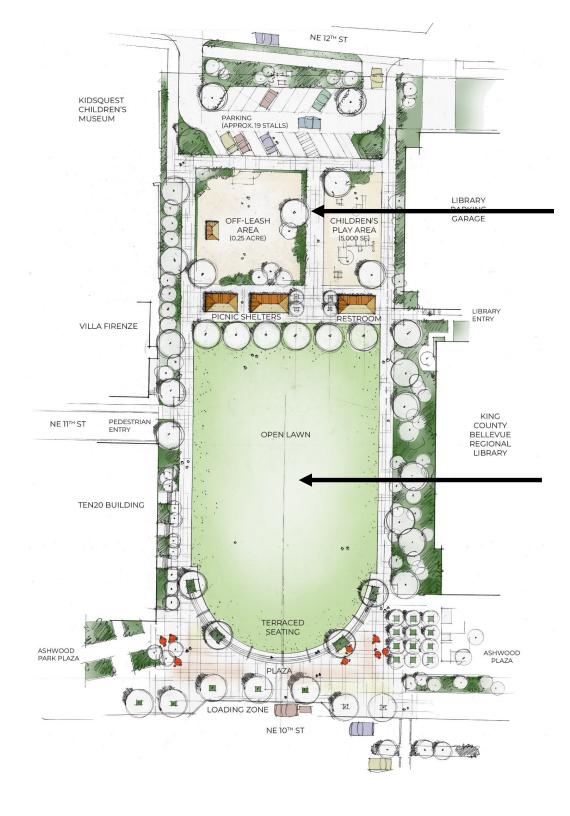
Ashwood Park Site Plan 1990 Adopted Resolution No. 5338

Alternative F



Key attributes

- One way parking loop
- Small OLA
- Children's play area
- Restroom and two picnic shelters
- Terraced seating
- Open, unscheduled lawn
- Large plaza space
- Wide accessible pathways



North Half

Access and Parking Off Leash Area Children's Play Area Picnic Shelters Restroom

South Half

Open Lawn Terraced Seating Plaza Loading Zone Access and Paths






Wide paths / perimeter access



OLA shelter, seating, surfacing options



OLA fencing and gates





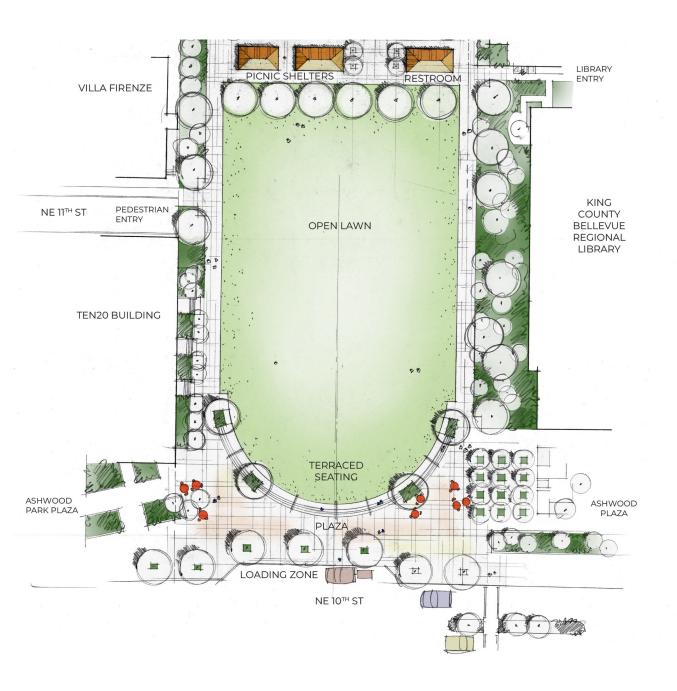
Children's play area




Picnic shelter style option



Restroom style option



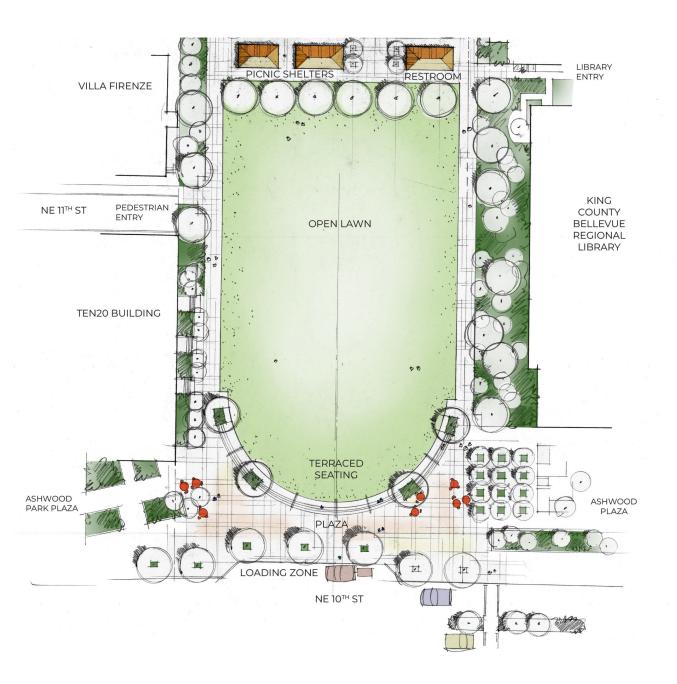


Plaza and terraced seating



Plaza and terraced seating







Plaza and terraced seating



Plaza furnishings



Alternate use of loading zone

Alternative G



Key attributes

- One way parking loop
- Larger OLA
- Art play
- Shelter integrated with large plaza
- Restroom mid-park
- Open, unscheduled lawn flush with plaza
- Large plaza space
- Wide accessible pathways



North Half

Access and Parking Off Leash Area Art / Play

South Half

Restroom
Open Lawn
Shelter
Plaza
Loading Zone
Access and Paths





OLA shelter



OLA perimeter fencing and planting



OLA surfacing





Art / play example



Art / play example



Art / play example





Restroom style option



Open lawn, curved path, shelter




Plaza seating





Shelter style option



Wide paths / perimeter seating



Shelter style option

Summary

Comparison Matrix

Program Element	ALTERNATIVE F	ALTERNATIVE G
Parking and Access	One-way ingress/egress with two new driveways and one double	One-way ingress/egress with two new driveways and one double
1000 E	bay of parking.	bay of parking.
Parking Stall Count	Approx 19 stalls (includes 2 ADA).	Approx 19 stalls (includes 2 ADA); layout shows an alternate striped
		stall to provide more separation between destinations; if both stalls
		are striped for access stall count is reduced to 18.
Stormwater Treatment and / or	Below grade treatment and detention with limited rain gardens in	Below grade treatment and detention with limited rain gardens in
Detention	the park.	the park.
Plaza Development	Located on south end of park and integrated with terraced seating	Located on south end of park with flush condition to lawn; includes
200	down to the lawn; includes open, flexible space with movable tables	large shelter, open, flexible space with movable tables and chairs
	and chairs and street tree plantings. Smaller plaza associated with	and street tree plantings.
	restroom and shelters mid-park.	
Plaza Size	Approx 10,000 SF.	Approx 14,000 SF.
Park Structures	Restroom building with 4 single user stalls; 2 moderate size picnic	Restroom building with 4 single user stalls; 1 large shelter; 2 small
	shelters; 1 small shelter within the Off-Leash Area.	shelters within the Off-Leash Area.
Picnic Shelter Amenities	Picnic shelters provide cover and accomodate approx. 10 (8-top)	Large shelter provides cover for approx. 8 (8-top) picnic tables, grill,
	picnic tables	preparation surface and a small open space for misc. uses
Lawn Area	Approx 25,000 SF.	Approx 22,000 SF.
Off-Leash Area	Approx 10,890 SF (0.25 Acre) includes tree and shrub plantings at	Approx 21,780 SF (0.50 Acre) includes tree and shrub planting at
	perimeter.	perimeter.
Children's Play Area	Traditional play equipment, approx 5,000 SF.	Play features integrated as artwork, approx 1,000 SF.
Planters and stairs along east	No change to structure however additional planting and walkway	No change to structure however additional planting and walkway
façade of Ten20 building	extension to new path.	extension to new path.
	Program Elements Common to All Altern	pativos
· · · · · · · · · · · · · · · · · · ·		
Open unscheduled lawn		
Perimeter path, seating		
Restroom and shelter(s)		
Access to NE 11th and Library		
Connections to existing plazas along south frontage		
Removal of vehicular access through library		

Summary

- Preferences
 - Adopted 1990 Master Plan
 - Alternative F or G
 - Program elements
 - Aesthetic quality

Next Steps

Timeline



Please share your Preferences!

Survey available on the project website
 December 5, 2024 to January 10, 2024

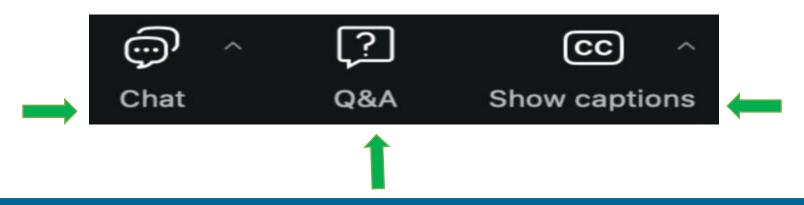
Website: <u>bellevuewa.gov/ashwood-master-plan</u>

Zachariah Collom, Project Manager

Email: Zcollom@bellevuewa.gov

Questions and Answers

- Find the Question & Answer (Q&A) feature!
 That's the way to ask questions and make comments
 - •If you see a question that you also wanted to ask, click on the thumbs-up icon to "upvote" the question
- To keep us on time, we have consolidated similar questions



Questions and Answers

- If you are dialing in by phone, you can participate by pressing *9 to raise your hand.
 - •When called on, press *6 to unmute