## **Enhancement Program**



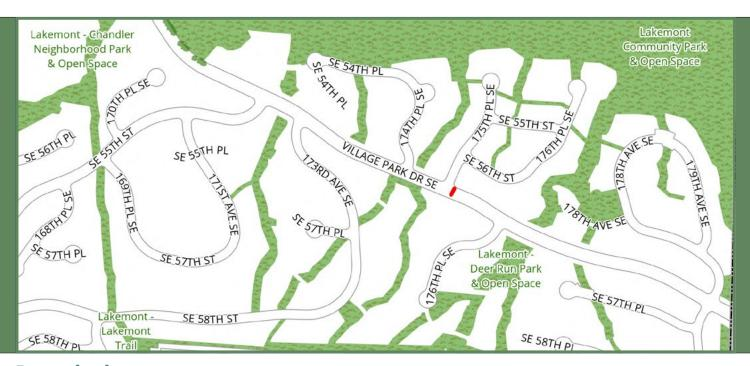


**CL-1: Village Park Dr to Brighton Neighborhood Flashing** 

**Beacon Crossing** 

Cost: \$250,000

**Location:** 175th PI SE and Village Park Drive SE



**Description:** This project would install a new pedestrian-activated flashing system, marked crosswalk, upgrade the existing streetlight, and curb ramp improvements at Village Park Dr SE and 175th Pl SE. Flashing beacons would be added on each side of the street. This project would connect the crosswalk to the existing sidewalk on both sides of the street.



## **Enhancement Program**



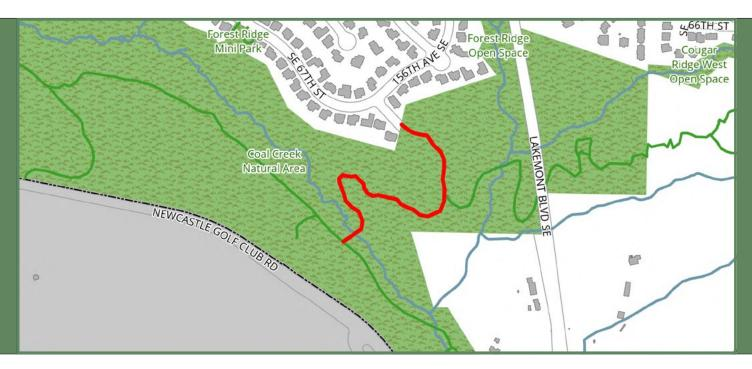


**CL-2: Coal Creek Trail Connection from 155th PI SE** 

Cost: \$235,000

Location: Coal Creek Natural Area (Coal Creek Open space)

15400 SE Newcastle Coal Creek Rd.



**Description:** This project would install approximately 1000 linear feet of new 4-foot-wide gravel surfaced walking trail. Project would include the installation of a 85-foot pedestrian trail bridge to cross ravine and stream to make trail connection from Coal Creek Park to existing park properties to the east

of Lakemont Boulevard. This project would also include the installation of four (4) park directional bollards with wayfinding signage.





#### **Enhancement Program**





CL-3: SE 46th St and 164th Ave SE Flashing Beacon and Crossings

Cost: \$350,000

Location: SE 46th St and 164th Ave SE



#### **Description:** This project would install a new

pedestrian-activated flashing beacon system and new marked crosswalk on the South side of SE 46th St and 164th Ave SE. Flashing beacons would be added on each side of the street. *The existing marked crosswalk south of this intersection at SE 46th Way and 164th Ave SE would be removed.* A second new marked crosswalk would be added on the East side of SE 46th St and 164th Ave SE. This would require the removal of part of the existing median on SE 46th St. The proposed project would include associated curb ramp upgrades and overlay. \*If selected by NEP voting, additional funding from other city programs would be applied to the overall project cost which far exceeds NEP funding.





## Neighborhood Enhancement Program





**CL-4: Winfield Open Space Trailhead Landscape Improvements** 

Cost: \$10,000

**Location:** 16544 SE Cougar Mountain Way (165th Pl SE dead end)



**Description:** This project would involve the landscape enhancement of a trailhead into Winfield Open Space located at the end of 165th PI SE. The scope of work would involve the removal of turf grass, soil preparation, installation of native plant material, and mulching. The new plantings would be watered and maintained by city staff until established and self-sustainable.







#### **Enhancement Program**





CL-5: SE 46th St and 167th Ave SE Flashing Beacon and

**Dynamic No U-turn signs** 

Cost: \$275,000

Location: SE 46th St and 167th Ave SE



#### **Description:**

This project would upgrade the existing crosswalk on the west side with a pedestrianactivated flashing beacon system near the Cougar Ridge Elementary School. Flashing beacons would be added on each side of the street. The proposed project would also include a dynamic no U-turn sign, in effect during school hours.







#### **Enhancement Program**





**CL-6: Basketball Court Fence Addition** 

Cost: \$25,000

Location: Lewis Creek Park



**Description:** This project would install a 10-foot high fence along 3-sides of the park's basketball court.





## **Enhancement Program**





## CL-7: Cougar Mountain/Lakemont Area Invasive Vegetation Removal & Tree Planting

Cost: \$275,000

**Location:** Various city managed greenbelts within the Cougar Mountain/Lakemont neighborhood including, but not limited to, Lakemont Community Park & Open Space, Coal Creek Natural Area, Lakemont Highlands Park & Open Space, and Lewis Creek Park.



**Description:** This project would involve the removal of non-native vegetation from city managed greenbelts within the Cougar Mountain/Lakemont neighborhood. The scope of work would involve the removal of non-native vegetation including blackberry, ivy, and holly. The scope of work would also include the planting of native trees and shrubs with an emphasis on creating additional tree canopy where opportunity exists. The new plantings would be watered and maintained by city staff until they are established and self-sustainable.





#### **Enhancement Program**

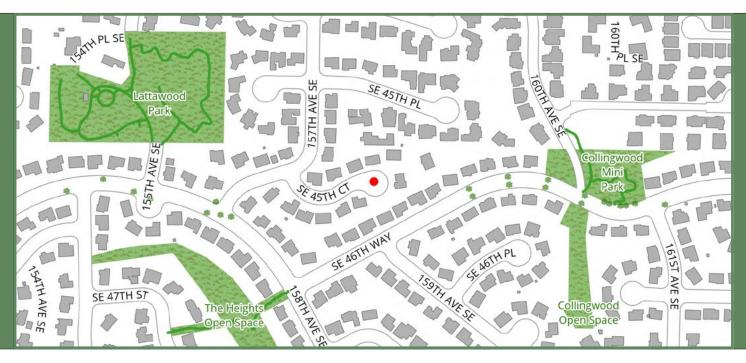




CL-8: SE 45th Ct Cul-de-sac island Improvements

Cost: \$100,000

Location: SE 45th Ct cul-de-sac island east of SE 45th Ct and 157th Ave SE



**Description:** This project would remove and redesign the existing cul-de-sac island at SE 45th Ct, east of SE 45th Ct and 157th Ave SE. A new cul-de-sac island with a smaller radius to allow sufficient turning movement of vehicles would be installed at this location. The proposed project would include new curb around the traffic circle, asphalt, and vegetation at this location.







## **Enhancement Program**



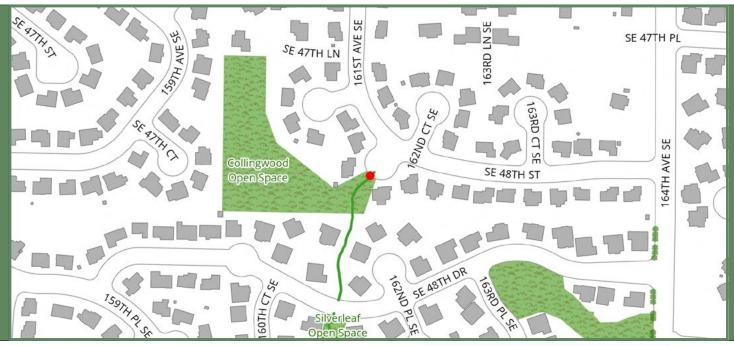


**CL-9: Silverleaf Trail Enhancements** 

**Cost:** \$15,000

Location: Silverleaf Trail (Collingswood Open space) Trailhead by address

16107 161st Ave SE



**Description:** This project would install the following upgrades to existing trail transition that is muddy and impassable in the fall and winter - Techno Earth grass grids with drainage in wet trail area as it enters the grass trailhead that connects to 161st Ave SE in Collingswood and renovation of lawn area for improved drainage.



## **Enhancement Program**

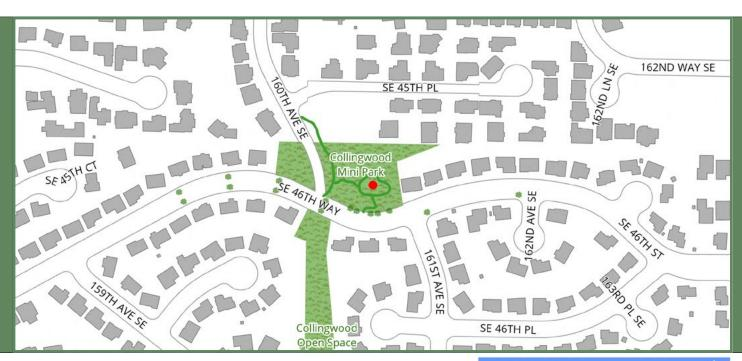




**CL-10: New Play Equipment** 

Cost: \$225,000

**Location:** Collingwood Mini Park



**Description:** This project would remove existing play equipment and fall surface and replace with new play equipment/fall surface. New play equipment may take on a forest theme.









## **Enhancement Program**





**CL-11: Pedestrian Bridge Upgrade** 

Cost: \$20,000

**Location:** Lakemont Park



**Description:** This project would add anti-slip material to existing pedestrian bridge planks.









#### **Enhancement Program**





CL-12: SE 60th St/170th Ave SE Flashing Beacon Crosswalk

Cost: \$250,000

Location: SE 60th St and 170th Ave SE, West side



**Description:** This project would install a new pedestrian-activated flashing system, marked crosswalk, upgrade the existing streetlight, and curb ramp improvements at SE 60th St and 170th Ave SE. Flashing beacons would be added on each side of the street. The proposed project would connect the neighborhood to the existing sidewalk on the south side next to the Open Window School.







#### **Enhancement Program**





**CL-13: Lakemont Blvd Trail Connection to Coal Creek Natural Area** 

Cost: \$235,000

Location: 6750 Lakemont Blvd SE Bellevue WA 98059



**Description:** This project would install approximately 1000 linear feet of new 4-foot-wide gravel surfaced walking trail with a crosswalk and signal located at Lakemont Blvd to facilitate safe crossing for trail users. Project would include the installation of a 100-foot pedestrian trail bridge to cross ravine and stream to make trail connection to the proposed park open space on the eastside of Lakemont Blvd. This project would also include the installation of (4) park directional bollards with wayfinding signage.



