

Neighborhood Area Planning

Deborah Munkberg September 2018

Neighborhood Area Planning Program

- Based on Comprehensive Plan
- Strategic, action-focused
- Ground-up community process






Relationship to Comprehensive Plan

Comprehensive Plan Volume 1

Neighborhood Area Plans CP Volume 2

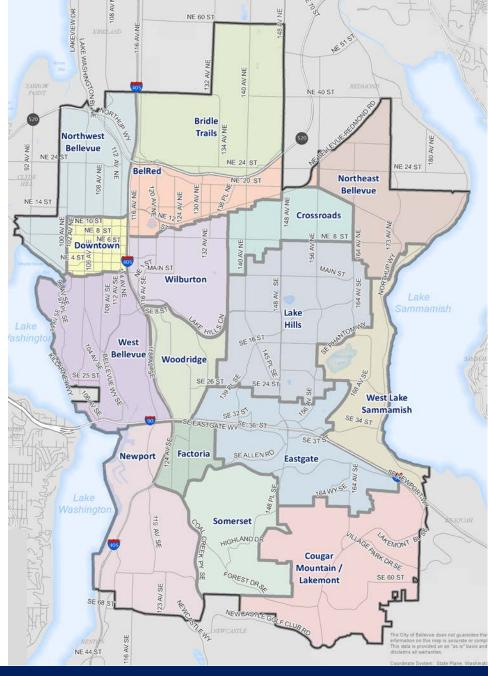
Land Use Regulations





Neighborhoods Element

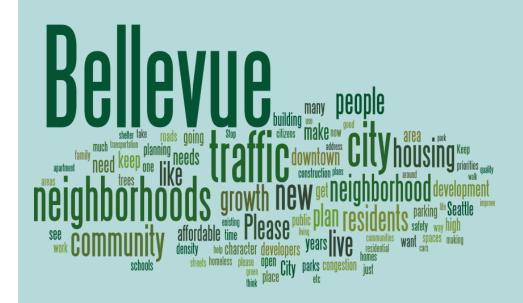
- Establishes 16 neighborhood areas
- Articulate vision
- Strategies for adapting to change while preserving what is valued





What will be in the plans?

- Community profile
- Opportunities map
- Relationship to Comprehensive Plan
- Vision and strategies



Vision and Strategies

Community Gathering Places



Neighborhood centers are places with concentrations of businesses and services, housing, gathering places and green spaces that provide residents with options to live a healthy, active lifestyle. In neighborhood centers. getting around by walking, biking or wheelchair is safe, attractive and convenient: and access to high-quality. transit and protected bikeways make it easy to get to the rest of the city. and region.

When services and other destinations are clustered in compact areas, economic viability is strengthened, and walking, transit and bicycling become more practical. As a result, other elements of a complete community are supported and more people will have easier access to centers of community life and activity, and they will serve as anchors for 20-minute living.

Neighborhood centers include:

Neighborhood businesses and services Quality, affordable housing Healthy and affordable food Active transportation — walking, biking and transit

Action Plan Comprehensive Plan Policies Related Action Areas Actions Partners. Central City planning: Complete the Central City 2035 Plan BPS, PBOT, BES, PP&R, PDC, OHWR, PWB, PHB to enhance the role of the central city within the Healthy Connected City network and to expand opportunities Promote maintenance and for Central City neighborhoods to develop as complete establishment of small-scale. activity areas within Broadband in neighborhoods: Identify and create several high-capacity broadband access points in neighborhood neighborhoods that encourage enters. Improve and expand free Wi-Fi access at publiclypedestrian patronage and wned and accessible buildings, such as schools and libraries. provide opportunities... Quality, affordable housing: Complete the citywide housing strategy and use it as a basis for regulations, location Support neighborhood efforts to es, incentives and public-private partnerships that help cate new well-designed, energy efficient, affordable housing maintain and enhance in service-rich, transit-accessible locations in and around their character and appearance. neighborhood hubs. Explore opportunities to create housing for older adults. and mobility-impaired residents in service-rich, accessible locations; and ensure that workforce housing is part of the mix of housing in neighborhood hubs. As an initial project, construct and include workforce and Help communities o mains in senior housing in the Gateway-Glisan mixed-use/mixedtheir local, distince reincome housing development. neighb and chainter, while Transit and active transportation: Identify barriers to recognizing at som pedestrian and bicycle access to and within neighborhood centers, develop priorities for investment, neighborh og mar er fre. and implement policy changes and funding to ensure hubs have safe and convenient pedestrian and bicycle acoura and elopment of am hities, services and facilities the lare supportive of all types of INCLUDE WALKABLE ACCESS through investment, incentives... TO A PARK . SCHOOL . Encourage development of high-TRANSIT & & HEALTHY FOOD 6? quality, well designed housing in and around neighborhood. centers and near transit — at a variety of sizes and cost ranges.

Outcomes

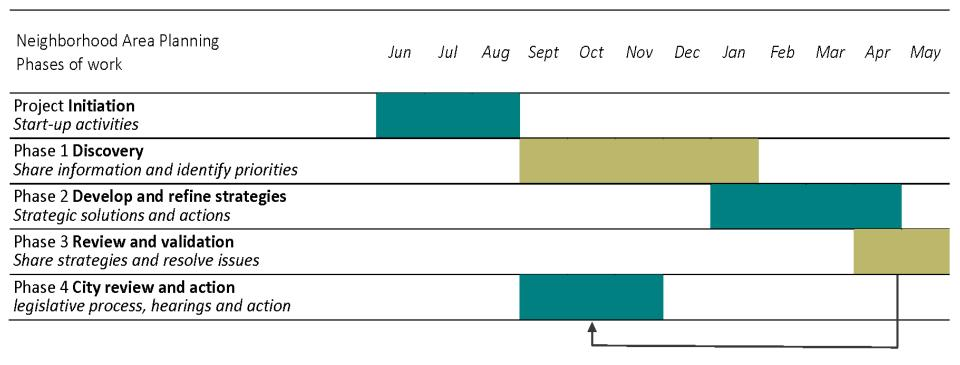
- Strategies and actions
- Neighborhood-based actions
- Inform future Comprehensive Plan updates
- Sense of ownership





Neighborhood plans: will be completed in about a one-year time frame

Work Program





Neighborhood Engagement

- Grass roots
 - Neighborhood associations, community groups, faith networks, business, schools
- In person, In neighborhood
- In-person and online engagement
- Neighborhood workshops
 - Trained citizen facilitators



Key Audiences

- Broad and targeted outreach
- Ethnic and cultural groups
- Language
- Millennial generation
- Families with young children
- Renters
- New residents





Engagement tools

- Online
 - EngagementHQ
 - Social media
 - Mobile apps
- Meetings and activities
 - Community-wide workshops
 - Discussion circles
 - Interest groups
 - Tactical urbanism









Additional Engagement Tools

- Arts and artists
- Virtual reality exercise
- StoryCorps/TED talks
- Storefront/planner in the neighborhood
- Walking tours
- Neighborhood photographs
- Neighborhood events
- Schools/youth participation
- Meeting in a box







Northeast Bellevue

10,500 persons

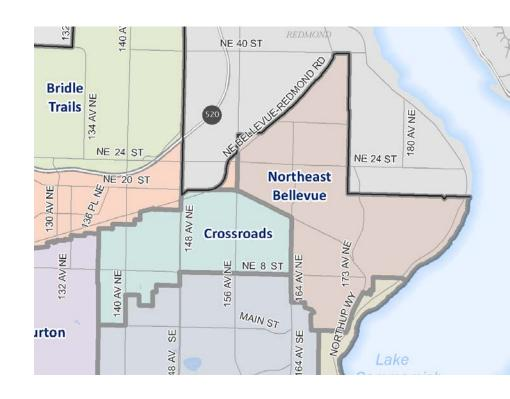
1,413 acres

Diverse and multilingual population

Balanced age distribution

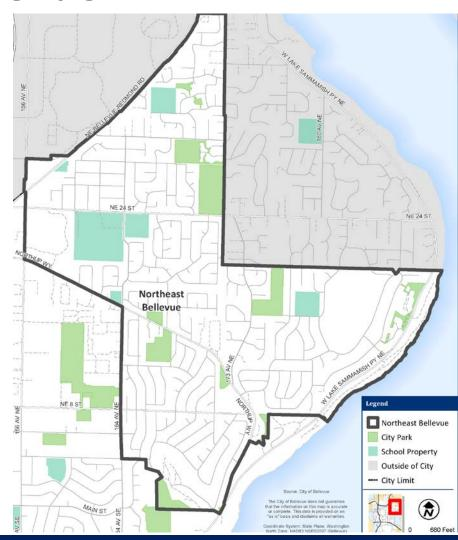
18% renters

94% single family homes



Parks in Northeast Bellevue

- 77 acres parks & open space
- **3.3** miles trails
- 67 acres public schools/libraries
- 58% households within 1/3 mile walking distance of park/trail entrance
- 11% households within 1/3 mile walking distance of school grounds



Northwest Bellevue

9,200 persons

1,323 acres

Diverse and multilingual population

Balanced age distribution

38% renters

56% single family homes



Parks in Northwest Bellevue

- 48 acres parks & open space
- **3.2** miles trails
- 0 acres public schools/libraries
- 77% households within 1/3 mile walking distance of park/trail entrance
- 2% households within 1/3 mile walking distance of school grounds

