
Grand Connection Framework Plan

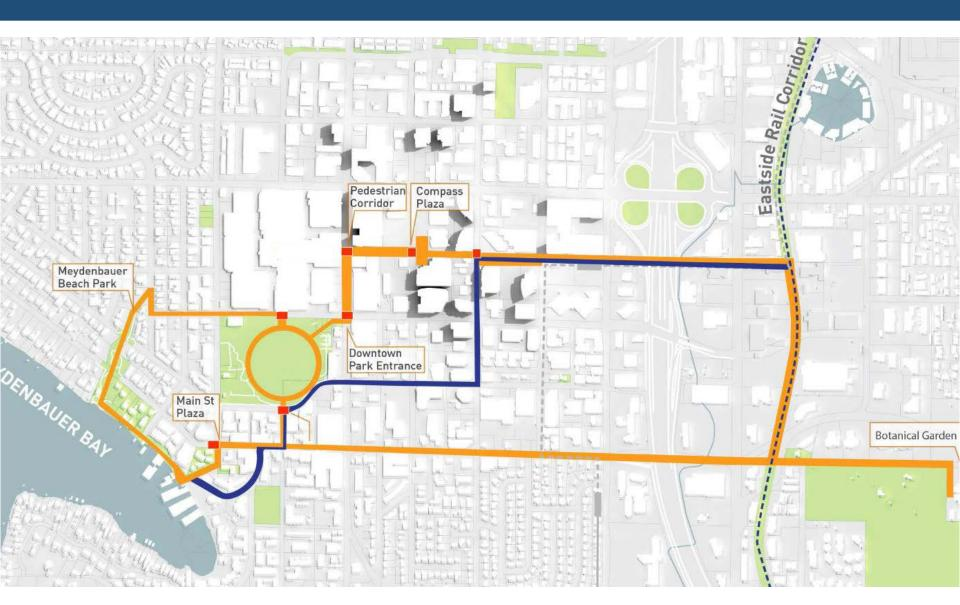
Bellevue Parks & Community Services Board



September 12, 2017

The Route






Draft Framework Plan



- Sequence One
 - Meydenbauer Bay to Civic Center District
- 11 Chapters
 - Introduction
 - Public Engagement
 - The Route
 - Route Identity
 - Cohesive Design Strategies
 - Art and Culture *
 - Connectivity and Mobility
 - Public Spaces
 - Interstate 405 Crossing **
 - Programming
 - Implementation and Next Steps



^{*}Appendix to the Framework Plan

^{**}Information only - covered in Volume 2 and Wilburton EIS

Draft Framework Plan



June -September

- Distribute to Council
- Open to public comment
- Presentations to boards, commissions, public, civic organizations

September - October

- Refine (Council Direction)
- Catalogue public comments for future refinements

October -November Return to Council for adoption

Park Board Discussion



Themes

- Civic Engagement
- Arts and Culture
- Diversity Inclusion
- Recreational Experiences
- Heritage
- Health and Wellness
- Those in Need







Parks & Open Space











Parks & Open Space



Initial priorities developed by the Citizen Advisory Committee

- Lake Bellevue, Sturtevant Creek and wetland as amenity
- A large civic space for events
- Play area for children
- Community gardens
- History incorporated into public spaces
 - Trestle
 - Mill
 - Agriculture
 - Diversity
- Activities and amenities around green spaces
 - Restaurants/shops on ERC
 - Green plazas with restaurants and shops



Old Fourth Ward Park - Atlanta, Georgia



