

Bellevue Planning Commission

Wednesday, September 23, 2015

5:30 to 8:30 p.m. • 1E-113 City Hall • 450 110th Avenue NE, Bellevue

Agenda

Regular Meeting, to be preceded by walking tour of southern portion of Downtown Bellevue

5:00 p.m.		Dinner available for Planning Commission	
5:30 p.m.	1.	Walking Tour of Southern Portion of Downtown Bellevue Open to the public; wear comfortable shoes; please contact Patti Wilma (pwilma@bellevuewa.gov or 425-452-4114) with any accessibility needs by noon, Sept. 22.	Pg. 1
7:00 p.m.	2.	Complete Walking Tour/Short Break	
7:10 p.m.	3.	Call to Order Michelle Hilhorst, Chairperson	
	4.	Roll Call Michelle Hilhorst, Chairperson	
	5.	Approval of Agenda	
7:15 p.m.	6.	Public Comment* Limited to 5 minutes per person or 3 minutes if a public hearing has been held on your topic	
	7.	Communications from City Council, Community Council, Boards and Commissions	
	8.	Staff Reports ARCH Awards	
	9.	Draft Minutes Review September 9, 2015	
	10.	Study Session	
7:35 p.m.		A. Downtown Livability Review timing of "Early Win" Code Amendments Patti Wilma, Community Development Manager Emil King, Strategic Planning Manager	Pg. 5

7:50 p.m.

B. Bellevue Parks and Open Space System Plan Update
Introduction to project, commencing Fall 2015
Camron Parker, Senior Planner

11. Public Comment* - Limited to 3 minutes per person

8:30 p.m.

12. Adjourn

Agenda times are approximate

Planning Commission members

Michelle Hilhorst, Chair John deVadoss, Vice Chair Jeremy Barksdale John Carlson Aaron Laing Anne Morisseau Stephanie Walter

John Stokes, Council Liaison

Staff contacts

Emil King, Strategic Planning Manager 425-452-7223 Michael Kattermann, Acting Comprehensive Planning Manager 425-452-2042 Michelle Luce, Administrative Assistant 425-452-6931

^{*} Unless there is a Public Hearing scheduled, "Public Comment" is the only opportunity for public participation.

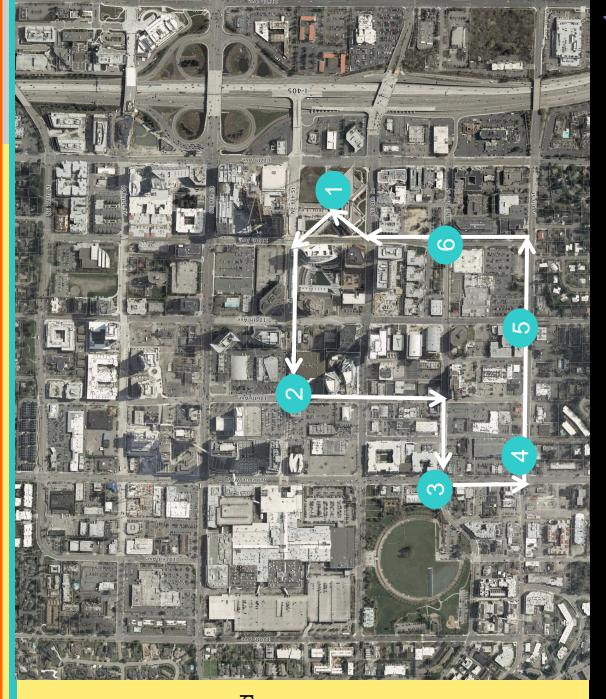
Wheelchair accessible. American Sign Language (ASL) interpretation available upon request. Please call at least 48 hours in advance: 425-452-5262 (TDD) or 425-452-4162 (Voice). Assistance for the hearing impaired: dial 711 (TR).

Walking Tour-South Route and Stops

- Civic Center / Metro Site / BTC Station DNTN-OLB
- Pedestrian Corridor 106th/Event Street &Office Core DNTN-01 & 02
- 3 Downtown Park & Old Bellevue DNTN-OB & MU
- Main Street & City Center South DNTN-MU
- Perimeter Design Districts A & B

5

6 Light Rail Route & East Main



Downtown Bellevue Walking Tour

Tour led by PCD Staff: Emil King - Strategic Planning Manager, Patti Wilma - Community Development Planning Manager, and Bradley Calvert – Urban Design Senior Planner

The September 23, 2015 Planning Commission meeting begins with a walking tour focused on an orientation to the Downtown Land Use Code and zoning framework. The tour will begin in the City Hall Plaza. The route map with scheduled stops is attached.

- Civic Center/ Metro Site/ BTC Station & DNTN- OLB
 Discussion of the development in the vicinity, building height and form, Pedestrian Corridor and the
 planned light rail system.
- Pedestrian Corridor, 106th Event Street and Office Core DNTN-01 & 02
 Discussion of existing and planned development including guidelines and standards that create Bellevue's urban form.
- Downtown Park & Old Bellevue
 Park improvement plans and Old Bellevue developments.
- 4. Main Street and City Center South DNTN-MU Development opportunity and the "wedding cake" framework.
- Perimeter Design Districts
 Perimeter Design Districts A & B and neighborhood transitions/interface
- 6. Light Rail Route and East Main district



Planning Commission Study Session

September 23, 2015

SUBJECT

Downtown Livability Initiative – Land Use Code Update

STAFF CONTACT

Emil King AICP, Strategic Planning Manager 452-7223 eaking@bellevuewa.gov Patti Wilma, Community Development Manager 452-4114 pwilma@bellevuewa.gov Planning and Community Development

DIRECTION NEEDED FROM PLANNING COMMISSION

Action X Discussion Information

At the Planning Commission's July 22 Study Session, there was interest expressed in proceeding with Downtown Land Use Code amendment "early wins". Staff proposes the following timing to address the "early wins" as identified by the Commission. The goal would be to forward a package of "early win" code amendment recommendations to Council near the end of the year.

This two-pronged LUCA approach, will allow the Planning Commission and staff to move forward with a set of "early wins", making progress on the Downtown Livability Land Use Code Update, while also continuing to review and analyze the set or more complex amendments.

The factors that the Planning Commission was asked to consider for the "early wins", included:

- Level of complexity
- Level of impact
- Level of interest from stakeholders and CAC
- Likelihood that early amendments will be useful between the time of early adoption vs. waiting and processing all amendments as one package

July 22 Planning Commission recommendations of issues to move forward as "early wins"	Proposed timing
Range of permitted uses Respond to changes in Downtown population needs, market and trends. Provides flexibility and eliminates process.	Staff to present draft amendments for discussion at October 14 Planning
Mechanical equipment location and screening Relates to ensuring that all building frontages are pedestrian- friendly.	Commission Study Session
Solid waste location and screening Updates space criteria for solid waste storage and adds location and screening criteria so as not to impact pedestrian environment.	
Signage for publically accessible public open space – require for all new and existing spaces Responds to need for identification and wayfinding to spaces open to the public such as plazas, through-block connections and pedestrian bridges.	
Vacant sites and buildings - maintenance and treatment Provides minimum standards for maintenance, restoration and/or screening of vacant site and buildings.	Staff to present draft amendments for discussion at October 28 Planning
Sidewalk café location criteria / intrusion into required walkway Identifies minimum clearance criteria to ensure compliance with ADA and Transportation Department standards. CAC did not analyze this specifically but did discuss adequate sidewalk widths in the context of open space and streetscape.	Commission Study Session
Reference best management practices (BMPs) and update plant list - identify streets to have curbside planting Updates plant/tree types calling for materials best for urban settings. Meets intent to implement Great Streets. Will speak to soil volumes, planting and protection methods, maintenance methods, etc.	

Note: Though the Commission recommended also initiating the Comprehensive Downtown Parking Study, City Council on September 14 deferred that potential work program item.

BACKGROUND

Council launched the Downtown Livability Initiative in 2013 to update the Downtown Land Use Code. A Council-appointed CAC was tasked with developing recommendations that built upon the City's successes and furthered the vision of the Downtown Subarea Plan. The Downtown Land Use Code has not been significantly updated since its inception in 1981 and does not reflect changes to the Downtown Subarea Plan that occurred in 2004.

Citizen Advisory Committee (CAC) Recommendations

The Final Report of the Downtown Livability CAC details the process, community engagement, and full set of recommendations developed by the group. Public outreach for the Downtown Livability Initiative involved a concerted effort to engage a broad spectrum of stakeholder communities. The CAC's recommendations are those of the group as a whole and, for each topic, include a reference to their relationship to livability.

The CAC set a broad framework for moving forward, and recognized that much additional work was needed to develop the fine-grain details needed for technical Code amendments. The recommendations represent the culmination of the CAC's work, but are a mid-point in the overall process.

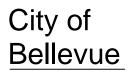
Hard copies of the CAC's Final Report and Land Use Code Audits have been provided to the Commission. All project materials may be found on the Downtown Livability web page at: www.bellevuewa.gov/downtown-livability.htm

Based on Council direction on May 26, 2015, the Planning Commission commenced their review of the Downtown Livability Citizen Advisory Committee's (CAC) recommendations for Downtown Land Use Code updates. At the June 24 and July 8 Study Sessions the Commission learned about the CAC recommendations covering the following topics:

- Public Open Spaces
- Pedestrian Corridor
- Design Guidelines
- Amenity Incentive System
- Station Area Planning
- Building Height and Form
- Downtown Parking
- Other Topics (mechanical screening, food trucks, etc.)

NEXT STEPS

Work will continue through the end of the year with the Planning Commission to review "early win" code amendments as well as the other portions of the CAC recommendations. As part of this overall work, a joint workshop with the Planning Commission and City Council focusing on the Amenity Incentive System is tentatively scheduled for November 9.





PLANNING COMMISSION

September 23, 2015

SUBJECT

Parks and Open Space System Plan Update

STAFF CONTACT

Camron Parker, Senior Planner, <u>cparker@bellevuewa.gov</u> 452-2032 Parks & Community Services

DIRECTION NEEDED FROM PLANNING COMMISSION

Action

X Discussion

X Information

BACKGROUND

Parks & Community Services is updating one of its long-range policy planning documents, the Parks & Open Space System Plan. The Parks Plan provides long-range policy and guidance on the acquisition, development and management of parks and open space citywide. It is also a foundational tool in developing the department's Capital Investment Program. The current plan was last updated in 2010 and is on a six year schedule for renewal and adoption by the City Council.

The input of the Planning Commission will be helpful in determining what changes we need to make to the plan to keep it future-focused and relevant considering the changing needs of the community today. Additionally, we have the opportunity to bring the plan into alignment with the newly updated Comprehensive Plan. As evidenced in the Comprehensive Plan Vision and the Parks, Recreation and Open Space Element, the idea of Bellevue as a 'City in a Park' remains a strongly held community value. Beyond that, the parks and opens space system plays an important role in achieving many Comprehensive Plan goals in other Elements including Transportation (trails), Environment (tree canopy and streams), Urban Design (place making), Neighborhoods (gathering spaces), Human Services (non-profit provider facilities), Economic Development (quality of life factors) and many others.

NEXT STEPS

Planning Commissioners are requested to provide your thoughts at the meeting on the following questions and bring questions of your own:

- Personally, how do you use the park, trail and open space system today? What type of recreation facilities and features would you like to see more of in the future?
- In general terms, how can the Parks & Open Space System Plan support the work and goals of the Planning Commission?

To further participate in the project and spur other thoughts about parks and recreation in Bellevue, please take five minutes to complete a survey that is currently open to all Bellevue park users. The survey, along with the current 2010 edition of the plan, is available at the following web page: www.bellevuewa.gov/park-plan.htm. You are welcome to share this survey link with any other Bellevue park users.



Planning Commission Schedule

September 23, 2015

The Bellevue Planning Commission typically meets on the second and fourth Wednesdays of each month. Meetings begin at 6:30 p.m. and are held in the Council Conference Room (Room 1E-113) at City Hall, unless otherwise noted. Public comment is welcome at each meeting.

<u>The schedule and meeting agendas are subject to change</u>. Please confirm meeting agendas with city staff at 425-452-6931. Agenda and meeting materials are typically posted the Monday prior to the meeting date on the city's website at:

http://www.bellevuewa.gov/planning-commission-agendas-2015.htm

<u>Date</u>	Tentative Agenda Topics
Sept 30	Planning Commission Annual Retreat
Oct 14	Eastgate Land Use Code Downtown Livability/Land Use Code
Oct 28	Downtown Livability/Land Use Code
Nov 9	Placeholder date for joint City Council-Planning Commission workshop regarding Downtown Livability/Incentive Zoning System
Nov 11	No meeting – Veterans Day
Nov 18	Eastgate Land Use Code Downtown Livability/Land Use Code
Nov 25	No meeting – Day before Thanksgiving
Dec 9	Eastgate Land Use Code Downtown Livability/Land Use Code
Dec 23	No meeting

From:

Carol <cbgibbs@msn.com>

Sent:

Friday, September 11, 2015 4:00 PM

To:

Balducci, Claudia; Wallace, Kevin R; Chelminiak, John; Robertson, Jennifer S.; Robinson,

Lynne; Stokes, John; PlanningCommission; Inghram, Paul; Matz, Nicholas; Rhett, Erika

Subject:

BR-MO Look back (overdue)

Council members & Planning Commission,

My name is Carol Gibbs. I have resided at 11418 N.E. 21st St since 1990. (25 years)


I am writing to you in regards to the BR-MO look back, which as you know way overdue. This is an opportunity for the city of Bellevue, the Medical and Health Care Community, Property owners and Developers, as well as the citizens of our community to develop our city's growth.

By raising the FAR in the BR-MO it would provide the opportunity for extensive growth. This is the time to make these changes before the planning and developing of this area in Bellevue is cut off. To the south we have Group Health, Overlake Hospital and Children's Hospital. To the North we have U of W Medical Facility. We are smack in the middle. With the easy access to 520 and 405 this area could be expanded, with the right zoning. Planning for the future takes place NOW!

We are a jewel in the rough. It would be a shame not to develop this area to the fullest extent.

Respectfully,

Carol Gibbs





PLANNING COMMISSION

September 23, 2015

SUBJECT

2016 Community Housing Recognition Awards

STAFF CONTACT

Michael Kattermann, AICP, Acting Comprehensive Planning Manager, mkattermann@bellevuewa.gov, 452-2042

Planning and Community Development Department

DIRECTION NEEDED FROM PLANNING COMMISSION

X Action

X Discussion Information

The attached memo from Arthur Sullivan and Klaas Nijhuis, with A Regional Coalition for Housing (ARCH) was in the Planning Commission packet for September 9, 2015. At that meeting, Commissioners were asked to consider two items for brief discussion at the September 23, 2015 meeting: 1) appointing a Planning Commissioner to serve on the award selection committee; and 2) nominations of individuals or projects for the 2016 Community Housing Recognition Awards.

BACKGROUND

The Planning Commission has the option of appointing one of its members to serve on the selection committee along with the ARCH Citizen Advisory Board. There is more information about the time commitment and schedule in the attached memo. If a Commissioner has a desire to serve and would like to volunteer, the Commission could appoint that individual. If there are no volunteers, there is no obligation to appoint and no further action is needed.

The other request from ARCH is for nominations of individuals or projects. PCD staff will also be considering potential nominees. However, because the deadline for submitting materials is prior to the next regular Planning Commission meeting, it is not likely that nominations could be brought back to the Commission before the October 5 due date. Please identify any potential nominees at the September 23 meeting for additional consideration and preparation of materials by PCD staff. A list of previous award recipients is on the last two pages of the attached memo.

NEXT STEPS

If the Planning Commission appoints a member to serve on the selection committee or would like to submit any nominations for the awards, PCD staff will follow-up with ARCH staff and provide the necessary information.

Together Center 16225 NE 87th Street, Suite A-3 ◆ Redmond, Washington 98052 (425) 861-3677 ◆ Fax: (425) 861-4553 ◆ www.archhousing.org

TO: Boards, Committees and Commissions

FROM: Arthur Sullivan, Program Manager

Klaas Nijhuis, Sr. Housing Planner

SUBJECT: 2016 Community Housing Recognition Awards

DATE: August 27, 2015

The ARCH Citizen Advisory Board (CAB) would like to extend an invitation to you to join them in the effort to solicit, review and evaluate nominations for 2016 Community Housing Recognition Awards. In the past, ARCH's CAB has been the sponsor of the ARCH Community Housing Recognition Awards. The purpose of the award program is to recognize people, projects and programs that address a range of local housing needs.

Please feel free to discuss this matter and, if you believe in the importance of recognizing quality housing on the Eastside, consider appointing a person from your board, committee or commission, to join the CAB in the 2016 Community Housing Recognition Awards selection process. You may also make a nomination for a person, project or program. You may do so in writing, by phone, at (425) 861-3677, or by emailing Klaas at knijhuis@bellevuewa.gov.

Nominations for awards are due by October 5.

Attached is some additional information to acquaint you with the different categories of awards and the criteria used to review and evaluate the nominations, and the tentative timeline we have set up for this year's awards process. While ARCH works primarily in the area of housing affordability for low and moderate income households, the planning efforts of our members strive to meet housing needs for the entire community. Therefore, ARCH's recognition of excellence in the area of housing is not limited to just housing for low or moderate income households.

Please contact Klaas if you have any questions about the awards process, or with the name of the person you want to appoint to the award selection process. The CAB/Selection Committee meeting to review nominations will occur mid-October or early November (your appointee will be notified of the place, time/date and other details as we get closer to the date), and the award ceremony will occur in the first quarter of 2016 (details being finalized).

Thanks for your consideration!

2016 ARCH COMMUNITY HOUSING RECOGNITION AWARDS NOMINEE INFORMATION

Nominated by: Phone: e-mail:		
Individual Nominee:		
1. Describe the organizational ac	ctivities of nominee	
2. Describe responsibilities/actio	n of nominee	
3. Specific issues that demonstra	te perseverance/action to over	come obstacles
4. How did nominee work with c community awareness	community/How have efforts in	ncreased
	e .	

2016 ARCH COMMUNITY HOUSING RECOGNITION AWARDS NOMINEE INFORMATION

Nominated by: Phone: e-mail:		
Pı	oject/Program:	
1.	Location of Project, or area organization serves	
2.	Income levels assisted and/or special need population served (Specific information on number of households at different income levels that have been helped)	
3.	What related support services are provided for households	
4.	Describe the basic financing package used for the housing	
5.	Cost Effectiveness: Detailed information on the level of public assistance/private assistance received to create housing	
6.	Describe how the project or program is tailored to East King County	
7.	Describe the hurdles that were overcome to achieve successes with project or program	
8.	How have this project or program's efforts increased awareness of the community's housing needs. (e.g. open houses, news stories, brochures, membership spread the work, etc.)	

9. Describe how neighbors and the overall community were involved/participated

in this effort

Previous ARCH Community Housing Recognition Awardees

Individuals

	Name	Description
2006	Linda Hall	Former Exec Dir, St. Andrew's Hsg Group
2006	Eric Campbell	Founder and Pres, CamWest
2006	Doreen Marchione	Pre and CEO, Hopelink
2002	Kathleen Pittis	Vice Pres., Community Dev., Key Bank
2002	Doreen Cato	KCHA Board Member
2002	Len Brannen	Shelter Resources Inc.
1998	Todd Bennett	Board Member, DASH
1998	Jan Dickerman	Staff, Multi-Service Center of NE King Co.
1996	Dan Watson	Ass't Director, King Co. Housing Authority
1996	Karin Frankenberger	Ex. Director, Kirkland Interfaith Transitions in Housing (KITH)

Programs

		Description
2006	Kirkland Housing Demonstration Program	Small sngle family home design
2006	Community Homes Adult Family Home Program	Permanent housing for persons living with developmental disability
2002	Master Builders Care Foundation 'HomeAid' Program	In kind donation of construction management, labor, materials for housing for the homeless
1998	LATCH Co-op Housing Mngt Model	Co-operative property management model by low income residents
1998	Mercer Island ADU Program	Accessory dwelling units for low, moderate and market rate households
1996	Sea-First Bank Com Dev Dep't	Division responsible for lending activities related to Community Reinvestment Act.

Projects

	Name	describitation de la company de la compa
2006	Greenbrier	Mixed use low income rental (seniors and families) and below market rate ownership housing
2006	Avondale Park	Transitional and shelter rental housing for homeless persons and families; ownershiphousing forlow income families and market rate ownership for families
2006	Evergreen Court	Low and moderate income senior congregate/assisted living
2002	Coal Creek Terrace	Low Income Family Ownership
2002	Hopelink Place	Family transitional rental housing
2002	Soho	Market rate ownership housing
1998	Lionsgate	Mixed Use-retail/market rate housing
1998	Klahanie	Low income family housing (rental)

1998 Cambridge Court	Low income senior housing (rental)
1996 Brandenwood	Senior housing (rental)
1996 Madison Place at Klahanie	Mixed income family housing (ownership)

CITY OF BELLEVUE BELLEVUE PLANNING COMMISSION STUDY SESSION MINUTES

September 9, 2012 Bellevue College 6:30 p.m. Library Media Center, Room D106

COMMISSIONERS PRESENT: Chair Hilhorst, Commissioners Carlson, Barksdale,

deVadoss, Laing, Morisseau, Walter

COMMISSIONERS ABSENT: None

STAFF PRESENT: Mike Kattermann, Erika Rhett, Chris Salomone,

Department of Planning and Community Development; Catherine Drews, Trish Byers, Development Services Department; Paul Bucich, Phyllis Varner, Utilities

Department;

GUEST SPEAKERS: Wayne Carlson, AHBL; Ray White, Bellevue College

RECORDING SECRETARY: Gerry Lindsay

1. CALL TO ORDER

The meeting was called to order at 5:45 p.m.

2. WALKING TOUR OF FUTURE EASTGATE TRANSIT-ORIENTED DEVELOPMENT (TOD) AREA

3. RECONVENE

After the walking tour and a short break, the meeting was called back to order at 6:54 p.m. by Chair Hilhorst who presided.

4. ROLL CALL

Upon the call of the roll, all Commissioners were present. Council Liaison Stokes was unable to attend.

5. APPROVAL OF AGENDA

A motion to approve the agenda was made by Commissioner Barksdale. The motion was seconded by Commissioner deVadoss and the motion carried unanimously.

6. PUBLIC COMMENT

Mr. Todd Woosley, PO Box 3325, spoke on behalf of the family that owns the Eastgate RV site. He said the family would like to have the opportunity to see the site redeveloped and he called attention to a letter previously submitted to the Commission regarding zoning changes. There are three specific things that are needed, first that residential use be a permitted use; that an FAR of 2.5 be allowed; and that building height up to six stories should be allowed. The residential use

and the building height are specifically called out in the Eastgate/I-90 plan, and the FAR issue is up for discussion.

Commissioner Carlson asked how many people currently live at the RV site. Mr. Woosley said the site is effectively a temporary residential area with people living in RVs coming and going. As envisioned, the site could have between 300 and 400 new housing units in a combination of sizes.

Mr. Don Kramer, 1610 North 1st Street, Yakima, said he and his brother are the second-generation owners of the Eastgate RV Park. He said the site has approximately 104 RV sites and on average there are two or three persons staying in each RV. The site runs 100 percent full. The site used to go all the way to I-90. The RV use has been in place for 45 years and the desire is to see the site developed to a higher and better use. The preference is for housing.

Commissioner Carlson asked if the vision for the site involves condos, townhomes or apartments, or single family housing. Mr. Kramer said his preference is for single family housing. Smaller units would be more attractive to college students. Residential units would reduce traffic on the roadways.

Answering a question asked by Chair Hilhorst, Mr. Kramer said everything is still in the planning stages, but an FAR of 2.5 will be needed in order to build the parking. Consideration has been given to including some retail on the ground floor level.

7. COMMUNICATIONS FROM CITY COUNCIL, COMMUNITY COUNCILS, BOARDS AND COMMISSIONS – None

8. STAFF REPORTS

Mike Kattermann, acting Comprehensive Planning Manager, announced that Paul Inghram took a job with the Puget Sound Regional Council. He noted that in the interim he would be staffing the Commission along with Emil King, Dan Stroh and Chris Salomone.

Mr. Kattermann called attention to a letter in the Commission packet from City Manager Brad Miyake addressing the diversity initiative. He explained that in the coming months training will be given to all city staff and all of the city's boards and commissions regarding cultural competence.

Mr. Kattermann also drew attention to a letter from Arthur Sullivan with A Regional Coalition for Housing (ARCH) in which he discusses the annual awards program and requests Commissioners to serve on the awards committee.

The Impact Hub in the Lincoln Center building has been chosen as the place for the Commission's annual retreat. It will be on September 30.

It was noted that the packet included several letters regarding the allowed FAR in the BR-MO zone along 116th Avenue NE north of the hospital district. A review of the BelRed area is part of the overall work program discussion staff is having with the City Council.

Commissioner Laing suggested it would be appropriate for the Commission to send a memo to the Council letting them know the Commission has over the past two years consistently heard from parties who are urgently awaiting the promised BelRed corridor look-back. Mr. Kattermann said the Council has been hearing from those same parties.

Mr. Kattermann informed the Commission that the city received an award for its community outreach efforts associated with the Comprehensive Plan update. The award is from the Washington Chapter of the American Planning Association.

Mr. Kattermann took a moment to thank Bellevue College for hosting the Commission meeting.

9. DRAFT MINUTES REVIEW

A. July 8, 2015

Commissioner Morisseau called attention to the second paragraph under the Roll Call on page 1 of the minutes and noted that in addition to being a structural engineer she is also a real estate agent.

A motion to approve the minutes as amended was made by Commissioner Laing. The motion was seconded by Commissioner Walter and the motion carried without dissent; Chair Hilhorst and Commissioner Carlson abstained from voting.

B. July 22, 2015

A motion to approve the minutes as submitted was made by Commissioner Laing. The motion was seconded by Commissioner Walter and the motion carried without dissent; Commissioner deVadoss abstained from voting.

Chair Hilhorst asked staff to provide the Commission with an update regarding where things stand relative to the parking code amendments for Old Bellevue, and how the issue of vacant sites and buildings is being addressed. Mr. Kattermann said an update would be provided at the next meeting.

10. STUDY SESSION

A. NPDES Development-Related Code Review

Legal Planner Catherine Drews introduced Wayne Carlson, consultant with AHBL, the firm hired to serve as the city's consultant in moving through the process of implementing the principles of low-impact development into enforceable standards and codes. She also noted Phyllis Varner, NPDES permit manager, and Paul Bucich, Assistant Director of Engineering Services, both with the Department of Utilities, were also present.

Mr. Carlson explained that LID, the acronym for low-impact development, is a stormwater and land use management technique intended to mimic the natural hydrology of sites. The issue incorporates the land use principles of clustering, minimizing vegetation loss and impervious surface area loss, and best management engineering practices such as bioretention, permeable asphalt, porous concrete, green roofs and cisterns. There is an NPDES permit that requires integrating the principles and best management practices (BMPs) into the code. During the pre-European period in the Northwest, very little stormwater actually ran off sites; it primarily was infiltrated or evapotransporated. With urbanization came runoff and the inevitable scouring of streams. Over the years the stormwater requirements for both flow control and treatment has been ratcheted up by the Department of Ecology.

Ms. Drews said the LID principles are one of several conditions that are part of the City's

NPDES stormwater permit. The deadline for incorporating and adopting LID principles into code amendments is December 31, 2016. Incorporating LID BMPs is a separate action that is being addressed by Utilities. The intent of the revisions is to make LID principles the commonly and preferred approach to site development. The revisions will be devised to minimize impervious surfaces, reduce the loss of native vegetation, and reduce stormwater runoff in all types of development situations. There will be no focus on retrofitting; the principles will apply only to new development and redevelopment.

Continuing, Ms. Drews said a document has been written to guide the process. Called *Integrating LID Into Local Codes, A Guidebook for Local Governments*, the guide was prepared by the consulting firm AHBL for the Puget Sound Partnership. She stressed that there are no metrics provided, so each jurisdiction is allowed the flexibility to determine the most appropriate standards.

Mr. Carlson said each jurisdiction operating under the permit has its own unique zoning codes, subdivision regulations and engineering standards. The decision of the Pollution Control Hearings Board was that they should all be harmonized with the Growth Management Act (GMA) in ways that make sense to each jurisdiction. There is less flexibility with the BMPs given that they are based on engineering feasibility rather than land use principles.

Ms. Drews said the LID principles take more of a holistic view of sites ahead of development or redevelopment. Sites that are undeveloped may present opportunities to use the principles in ways a site in the downtown may not. In every case, the BMPs that are feasible will need to be utilized. The LID principles have in part already been incorporated by the city; specifically, the Western Washington Stormwater Management Manual has been adopted.

The project began with a meeting of all development review staff and staff from Utilities, Parks and Transportation. The initial focus was on an opportunity analysis to identify areas to look at first. There were seven meetings in all during which there was clear consensus that a one-size-fits-all approach will not work. There was also consensus that supporting growth in urban areas is appropriate and in line with the goals of the Comprehensive Plan, and that balancing environmental benefits with economic development goals will be important.

While the project is being undertaken in order to comply with the NPDES permit, it happens to support other Council programs and goals, including the newly adopted tree canopy goal of 40 percent, the goal of reducing greenhouse gases, aiding in salmon recovery, and furthering the city's reputation as a city in a park. All city departments are working together to make sure everyone is on the same page.

The Council has given a green light to starting the conversations in four areas: 1) looking at how to use LID earlier in the site design process; 2) reducing impervious surface coverage; 3) preserving and enhancing the tree canopy; and 4) improving options for cluster development.

Mr. Carlson said one thing staff highlighted is the fact that storm drainage concepts are sometimes shoehorned in at the end of the design process as opposed to integrating a deep understanding of the soils and site hydrology early on. He shared with the Commissioners photos of a LID cluster development in Pierce County called Meadow on the Hylebos where the landscaped areas were used for stormwater management purposes, all without having to reduce the number of units. By managing runoff in bioretention facilities distributed throughout the site, the need for a detention pond was eliminated.

Commissioner Laing asked if the work program will include the GMA density goals as part of

the analysis. Ms. Drew allowed that it would be as part of balancing competing needs. Prior to 1990 there were no requirements to treat stormwater. The initial steps included vaults, pipes and retention ponds and everyone thought that was the way to go. Since then it has been learned that that approach is less than ideal and results in stream scouring. The LID approach is focused on slowing the water down.

Commissioner deVadoss asked if there has been any review of cities comparable to Bellevue to determine what others have done or plan to do. Mr. Carlson said information has been collected from all area cities as well as others. The collected data includes matrices of impervious surface cover and things related to site design and clustering. Commissioner deVadoss noted from the documentation use of the term "preferred and commonly used approach" and asked what the proposal is for making certain actions the preferred and commonly used approach. Ms. Drews said that is exactly what will be determined through the process. Mr. Carlson pointed out that the phrase was pulled directly from the NPDES permit. Ms. Drews pointed out that all 85 jurisdictions subject to the permit requirements are facing the same issues. Some jurisdictions have stepped ahead so it will be possible to see what conclusions they have reached.

Mr. Bucich said he has been involved with LID for 20 years. The biggest challenge involves helping people understand what it is and what it is not. He noted that the Meadows development represents only one application of the LID principles. Another approach would be to divide a site in two, put a 30-story highrise on one side and leave the other side for disbursing stormwater. At the time the Pierce County development was built, there were questions as to whether or not anyone would buy units with much smaller yards. The fact is the properties were all sold and fully occupied in a very short period of time, which in part is a reflection that what people want and how they use their properties has changed. The development includes a lot of pervious surfaces which allow stormwater to flow directly into the ground.

Commissioner Barksdale asked how LID fares when it comes to cost and maintenance. Ms. Drews said a condo project recently came to the city that needed, but was denied, access to a private detention pond. Instead of pumping stormwater uphill to a city system, the developer installed injection wells, which allow the runoff to flow into the soil, and save a great deal of money in the process. Mr. Bucich added that there are several studies showing that the use of LID techniques is less expensive than the standard stormwater treatments. There are no catch basins and no pipes. On constrained sites it may be necessary to place a concrete vault underground, but on less constrained sites ponds can be constructed at the loss of one or more building sites. There are maintenance costs associated with the standard approach to treating stormwater runoff and they are well known. LID is fairly new to the Northwest but Florida has been implementing the principles for more than 25 years and typically the maintenance costs have been found to be less than the traditional approach.

Mr. Kattermann commented that the construction techniques are just as important as the end product. In a typical development project, sites are often scraped and regraded, an approach that takes away much of the natural drainage ability of the site. Implementing LID principles can mean far less site scraping, the result of which is the retention of more of the natural vegetation and soils that function in a natural state.

Commissioner Laing said one option would be for cities to create regional stormwater collection and treatment. He urged the Commissioners to research the Cooper Crest subdivision in Olympia. The low-impact development came online in the mid-2000s and is a textbook example of how good ideas do not always work. The development underscores why a one-size-fits-all approach does not work. Other options for reducing runoff include jurisdictions reducing right-of-way widths and the amount of required paving; and the state approving different pavement

types and standards. Under Land Use Code 20.20.010, Bellevue allows a 35 percent structure coverage and 50 percent impervious surface coverage; that may or may not be sufficient to meet the new NPDES permit, and the Commission will need to know that answer. Ms. Drews agreed that a single approach will simply not work in all circumstances. She emphasized the project is not looking at BMPs. Utilities is busy mapping the city to find out exactly where the best infiltration soils are and which areas have soils that resist infiltration, all with an eye on avoiding a Cooper Point situation, a development that came online when much of the science was still new.

Mr. Carlson said new information is coming to light all the time, and the mistakes made by some of the early pioneering projects have proved to be excellent learning tools.

Commissioner Carlson asked what about Bellevue's current structure keeps LID principles from being implemented already. Ms. Drews said the land use development code does not facilitate cluster development. The planners have identified the need to make changes to the planned unit development code to allow for better clustering. In most cases, all that is needed is a tweak here and there, not a full rewrite of the Land Use Code.

Ms. Drews said the schedule calls for updating the Transportation Commission on September 10, the Parks and Community Services Board on October 15, and holding public workshops on September 30 at City Hall, Lewis Creek Park on October 6, and the Northwest Art Center on October 15.

B. Bellevue College Update

Mr. Ray White, Bellevue College Vice President for Administrative Services, said his particular responsibilities range from capital to the grounds and maintenance, in addition to all auxiliary services, food services, the bookstore and the child care center. He commented that Bellevue College is currently celebrating its 50th year while facing big changes. The four-year programs now offered by the college represent only two percent of all the programs offered. Bellevue College President Dr. Rule has been seeking to develop a number of partnerships with other educational institutions, and the college is now able to offer a four-year degree in computer science.

Mr. White said the college spent the last year reinventing its strategic plan. The result is a five-year rolling plan that will be reviewed, updated and added to annually. The plan's goals are to be exceptional in delivering innovative and high-quality educational opportunities; to educate students to be global citizens and the next generation of leaders; to affirm equity and social justice for all; to be a vibrant and interactive community partner; to create effective support systems as part of becoming a large college; and to provide a nurturing and productive workplace in which the human potential can be cultivated. All planning done by the various departments must align with the overall strategic plan, including all academic planning.

An architect has been engaged to begin the process of developing a new campus master plan. The current plan was created in 2008 and brushed up in 2011. The community will be engaged as part of the update process. The hot topic is housing and the firm Perkins+Will has been retained to address it. The college is well positioned to receive federal funding to improve the connection between the transit center and the campus. Of the 7000 to 8000 students who visit the campus daily, 60 percent come from outside the district and need transportation options.

The campus has three main entrances, with the main entrance marked by a Shell gas station. The north campus is out by the baseball field and is tucked in beside the child care center, and the

south entrance is dimly lit and not a pleasant walk. The belief is that entrances could all be greatly improved. There is also a need for improved signage on the campus. The focus is on first improving the main entrance to facilitate pulling off the main road out of traffic, talk to public safety personnel through an intercom, and use digital signage to know where to go and where to park. An architectural rendering of what the main entrance might look like was shared with the Commissioners. The school is talking with the city about taking over the custodianship of the corner property fronting on 148th Avenue SE.

Mr. White said plans are being made to improve the sports fields, including lighting for the baseball field, and putting in both lighting and artificial turf on the soccer field. The sports fields are rented out as a source of income. The overall annual budget for the college is \$100 million, of which \$24 million comes from taxpayer funds. The balance of the budget is made up through a variety of means, including charging for parking, hosting weddings, renting out the sports fields, and bookstore sales.

With regard to student housing, Mr. White said the college is moving as fast as it can to bring units online. A three-phase approach has been drawn up in which the first phase will develop 350 beds in an apartment-style building having a mix of units with between two and four bedrooms. The first units are set to come online in March 2017. The other two phases likely will follow very quickly and will have an equal number of beds. The buildings will include some retail uses along with live/learn spaces and a large dining hall. Depending on the demand, the third building may look more like a dormitory.

Commissioner deVadoss noted his support for Bellevue College and said he was very glad to see it is growing. He commented that while investments in housing and transportation will be critical, it will also be important to conduct capacity planning to make sure the anticipated growth can be accommodated. Mr. White said Bellevue College is still a community college and the four-year degrees it is now able to confer has little to do with the institution's overall growth. The prime factor in projecting growth is the economy. Bellevue College is primarily a commuter school. The school has enjoyed a steady 2.5 to 3.0 percent annual growth rate, except during the recession when the number of students rose dramatically. The creation of desirable programs and degrees can also drive demand. The physical campus has the ability to expand into the areas currently used for surface parking.

A motion to extend the meeting by 30 minutes was made by Commissioner Walter. The motion was seconded by Commissioner deVadoss and the motion carried unanimously.

Commissioner Carlson asked if consideration has been given by the college to construct student housing where there is currently surface parking. Mr. White said projects have to pencil out. Structured parking can cost up to \$30,000 per space, and that means it is currently not feasible. Additionally, a large number of students do not have cars of their own.

Commissioner Walter commented that many students are currently traveling to the campus in cars. If housing were available to them, they would not need a car to get to classes, but they might need a car to go to their jobs and to do other things. Mr. White said the planned campus housing is not specifically for international students, but in fact the number of units to be developed would accommodate all of them, most of whom are currently in home stays or nearby apartments, and very few of whom have cars.

Chair Hilhorst said the Commission was previously informed that the college has been buying houses around the campus and she asked if that is where the three development phases will be located. Mr. White said several homes have been purchased in the Sunset Ranch area. Some of

the buildings will be removed, but the housing will in fact be constructed initially on what is now a parking lot. Later development phases will utilize the purchased properties.

Answering a question asked by Commissioner deVadoss, Mr. White said he would look into sharing the results of the feasibility study with the Commission. The study was done by former Commissioner Hal Ferris who was charged with keeping rents as low as possible. The board, however, has directed charging full market rate for the units. The savings generated from construction types and operations will be used to create housing scholarships to benefit students unable to pay the market rate.

Commissioner Walter said she welcomes having housing constructed on the campus.

C. Eastgate Land Use Code

Ms. Drews was asked to comment on how well the single room rental ordinance is working. She said several complaints have been filed and staff are working through them to determine which should be carried forward to enforcement so a precedent can be set. She said she is working with code compliance officers on training issues and enforcement tools. Staff are seeking a designated resource from the city attorney's office to focus on the enforcement process for the ordinance. Public information handouts are being developed, and resources are being dedicated to send one code enforcement officer to specialized training in Florida. A process and the proper documents will be developed for anyone wanting to apply to become the functional equivalent of a family.

Chair Hilhorst asked how many complaints have been filed and Ms. Drews answered that the number is close to 100, which could include multiple complaints concerning the same property.

Commissioner Walter asked what the training in Florida will entail. She was informed by Ms. Drews said the training will be specific to code enforcement in situations where single rooms are being rented in homes in single family areas.

Chair Hilhorst asked if to date the Director has had to step in to determine if a group is functioning as a family or single housekeeping unit. Ms. Drews said there have been two inquiries to date. Direction has been provided but no follow-up has been required.

11. PUBLIC COMMENT

Mr. Don Kramer, 1610 North 1st Street, Yakima, clarified that he has misspoke during the first petitions and communications. He said the vision for his property is multifamily, not single family. With a higher FAR, buildings on the site could be taller, leaving more of the site open to implementing LID principles.

12. ADJOURN

A motion to adjourn was made by Commissioner Barksdale. The motion was seconded by Commissioner Morisseau and the motion carried unanimously.

Chair Hilhorst adjourned the meeting at 8:51 p.m.