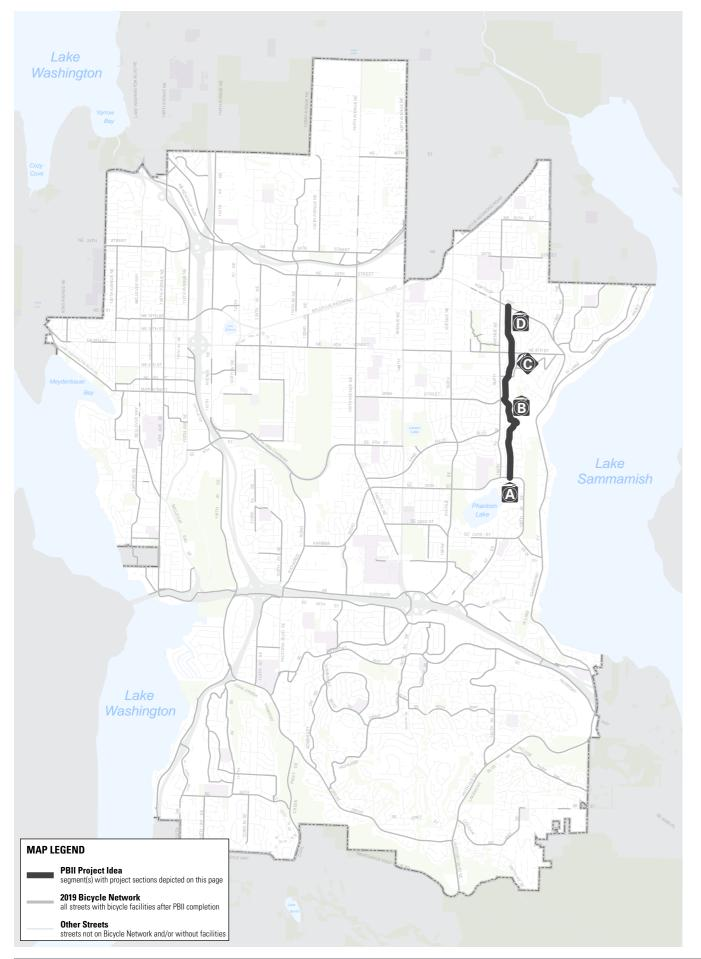


>>> NEIGHBORHOOD BIKEWAY PROJECT IDEAS

Project Idea No.	Location	From	То
NB-1	East Bellevue Bikeway	SE 14th St	Northup Way
NB-2	Newport Hills Bikeway	119th Ave SE	119th Ave SE
NB-3	Somerset Dr Bikeway	Forest Dr SE	Somerset Blvd SE
NB-4	Southwest Bellevue Bikeway	108th Ave SE	Main St



>>> PROJECT IDEA NB-1: EAST BELLEVUE BIKEWAY

Bicycle Classification:

Neighborhood Bikeway

Street Classifications:

Local

Traffic Volumes (AAWT):

N/A

Posted Speed Limit:

25 MPH

Existing Bicycle Facilities:

No bicycle facilities

Major Nearby Destinations:

Lake Hills Park, Phantom Lake Elementary School, Jewish Day School, Crossroads Park and Community Center, Ivanhoe Park

Bicycle Network Connections:

SE 14th St (PBC EW-3: Lake-to-Lake Trail), Main St,

NE 4th St, NE 8th St, Northup Way

Population (¼-mile buffer): 6,637 residents

Employment (1/4-mile buffer): 455 jobs

2009 Plan Projects: None

Representative Photos:

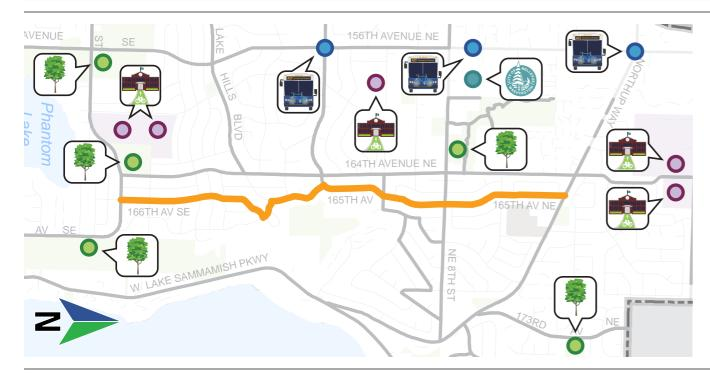








Photo Source: Google Maps Street View



Issues:

No specific issues identified.

Opportunities:

Neighborhood Bikeway (1.9 miles): 165th, 166th, and 168th Ave from NE 14th St to Northup Way

- **Nearby Transit:** Frequent Route 245 (stops along 156th Ave NE), RapidRide B Line (156th Ave NE at NE 8th St)
- Nearby Schools: Tillicum Middle School, Phantom Lake Elementary School, Interlake High School, Jewish Day School, Sherwood Forest Elementary School
- Nearby Parks: Lake Hills Greenbelt, Lake Hills Park, Weowna Park, Crossroads Park, Tam O'Shanter Park
- Nearby City Services: Crossroads Mini City Hall

Cost Estimates:

Capital: \$88,200 **O&M:** \$4,500 annually

What are Neighborhood Bikeways?

Neighborhood bikeways—known as "neighborhood greenways" and "bicycle boulevards" in some other cities—would be a new type of bicycle facility for Bellevue if this project idea is implemented. These are streets with low motorized traffic volumes and speeds, designated and designed to give bicycle travel priority.

Neighborhood bikeways would at minimum use signs and pavement markings (e.g., green-backed sharrows) to clearly identify the bike route to all road users. Additionally, traffic calming measures to manage speed and volume would be considered as potential treatments to provide a safe and comfortable bicycling environment for people of all ages and abilities at all points along the route

For this type of bicycle facility, there is no one-size-fits-all approach. National best-practice guidance will be considered together with local context and neighborhood input to determine which traffic calming treatments, if any, are appropriate for each neighborhood bikeway project idea. Further study is required to determine the specific type and location of treatments that would be implemented along this corridor if the project idea is ultimately pursued.



Green-Backed Sharrows

Shared lane pavement markings, also known as sharrows, are bicycle symbols that are placed in the roadway lane to indicate that people in motor vehicles should expect to see and share the lane with people on bicycles. Unlike bicycle lanes, they do not designate a particular part of the roadway for the exclusive use of bicycles.

Green-backed sharrows utilize high-visibility green paint to improve awareness of the presence of people on bicycles, who should use the sharrow to guide where they ride within the lane.



Speed Humps

Speed humps, also known as speed bumps, are used to reduce motor vehicle speeds. A speed hump is a raised area of roadwar pavement approximately 3 inches in height. They are different from the more severe speed humps you may find in a parking lot. A speed hump causes a vehicle to produce a rocking motion creating an uncomfortable sensation for the occupants of speeding vehicles thus encouraging the driver to reduce their speed. Bellevue uses two different designs based on roadway characteristics.





Traffic Circle

A traffic circle is a raised circular island located in the center of an intersection. This design requires vehicles to keep right and travel through the intersection in a counterclockwise direction around the island. The shape and size of the traffic circle is determined by the size of the intersection.

Traffic circles can be placed at four-legged and three-legged intersections. Installations of traffic circles can be very effective at reducing the number of vehicle collisions at an intersection.



Speed Dots

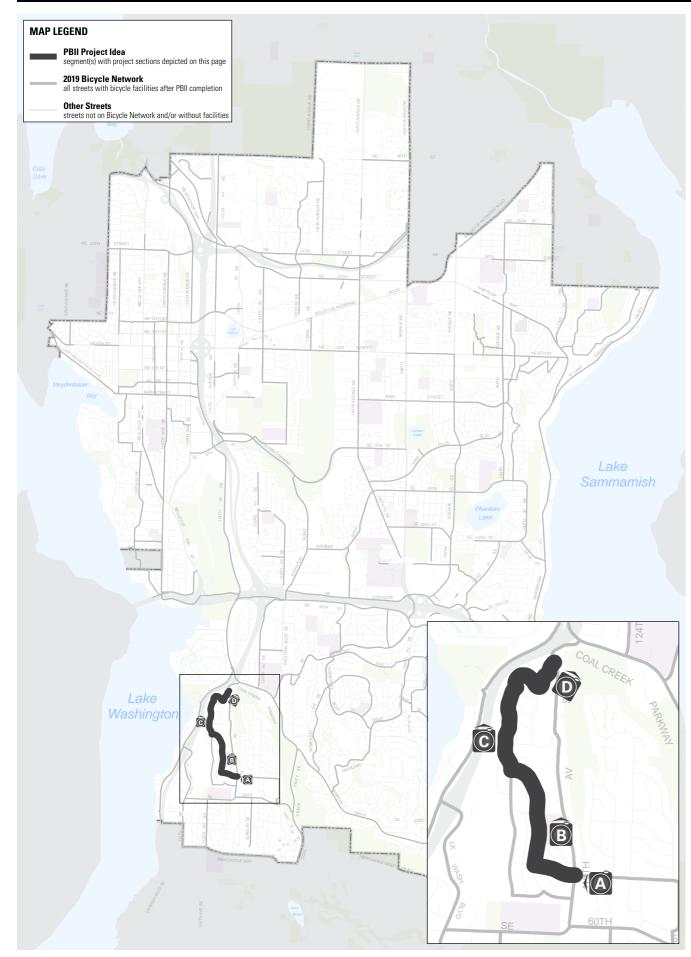
A speed dot is a small circular or oval island located in the center of the road at mid-block locations. It reduces vehicle speeds by narrowing the roadway and redirecting vehicles around the circle.

The effect on vehicle speeds depends on the roadway width, in addition to the size and number of speed dots. They can be used in a series resulting in a raised median effect but includes better driveway access. They can also be landscaped.



Chicane

Chicanes are a series of two to three curb extensions that alternate from one side of the street to the other forming S-shaped curves on what would be an otherwise straight roadway. Slow points are curb extensions that narrow a roadway, sometimes allowing only one car at a time to pass requiring vehicles at both ends to stop or yield before proceeding through.



>>> PROJECT IDEA NB-2: NEWPORT HILLS BIKEWAY

Bicycle Classification:

Neighborhood Bikeway

Street Classifications:

Local

Traffic Volumes (AAWT):

N/A

Posted Speed Limit:

25 MPH

Existing Bicycle Facilities:

No bicycle facilities

Major Nearby Destinations:

Newport Heights Elementary School, Newport Hills Swim and Tennis Club

Bicycle Network Connections:

SE 56th St, 119th Ave SE, 116th Ave SE

Population (¼-mile buffer):

2,746 residents

Employment (%-mile buffer):

258 jobs

2009 Plan Projects: None

Typical Street Sections:

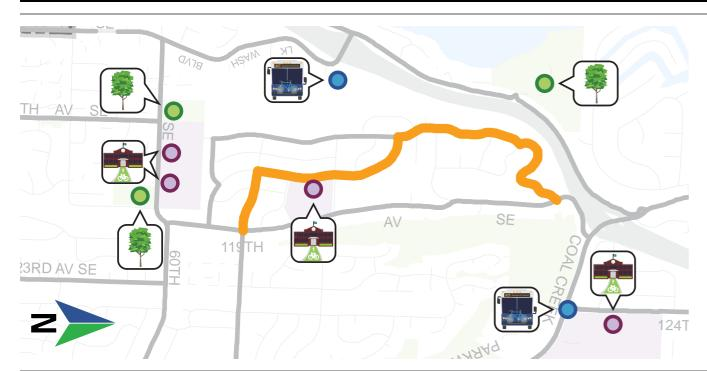








Photo Source: Google Maps Street View



Issues:

No specific issues identified.

Opportunities:

Neighborhood Bikeway (1.3 miles): SE 56th St, 117th Ave SE, 116th Ave SE, and Lake Heights St SE

- **Nearby Transit:** Newport Hills Park-and-Ride, frequent Route 245 (Coal Creek Pkwy SE)
- **Access to School: Improved bicycle connection to Newport Heights Elementary School
- Nearby Schools: Newport High School, Olde Middle School, Ringdall Jr. High School
- Nearby Parks: Newcastle Beach Park, Newport Hills Park, Tyler property park

Cost Estimates:

Capital: \$59,300

0&M: \$3,000 annually

What are Neighborhood Bikeways?

Neighborhood bikeways—known as "neighborhood greenways" and "bicycle boulevards" in some other cities—would be a new type of bicycle facility for Bellevue if this project idea is implemented. These are streets with low motorized traffic volumes and speeds, designated and designed to give bicycle travel priority.

Neighborhood bikeways would at minimum use signs and pavement markings (e.g., green-backed sharrows) to clearly identify the bike route to all road users. Additionally, traffic calming measures to manage speed and volume would be considered as potential treatments to provide a safe and comfortable bicycling environment for people of all ages and abilities at all points along the route

For this type of bicycle facility, there is no one-size-fits-all approach. National best-practice guidance will be considered together with local context and neighborhood input to determine which traffic calming treatments, if any, are appropriate for each neighborhood bikeway project idea. Further study is required to determine the specific type and location of treatments that would be implemented along this corridor if the project idea is ultimately pursued.



Green-Backed Sharrows

Shared lane pavement markings, also known as sharrows, are bicycle symbols that are placed in the roadway lane to indicate that people in motor vehicles should expect to see and share the lane with people on bicycles. Unlike bicycle lanes, they do not designate a particular part of the roadway for the exclusive use of bicycles.

Green-backed sharrows utilize high-visibility green paint to improve awareness of the presence of people on bicycles, who should use the sharrow to guide where they ride within the lane.



Speed Humps

Speed humps, also known as speed bumps, are used to reduce motor vehicle speeds. A speed hump is a raised area of roadwa pavement approximately 3 inches in height. They are different from the more severe speed humps you may find in a parking lot. A speed hump causes a vehicle to produce a rocking motion creating an uncomfortable sensation for the occupants of speeding vehicles thus encouraging the driver to reduce their speed. Bellevue uses two different designs based on roadway characteristics





Traffic Circle

A traffic circle is a raised circular island located in the center of an intersection. This design requires vehicles to keep right and travel through the intersection in a counterclockwise direction around the island. The shape and size of the traffic circle is determined by the size of the intersection.

Traffic circles can be placed at four-legged and three-legged intersections. Installations of traffic circles can be very effective at reducing the number of vehicle collisions at an intersection.



Speed Dots

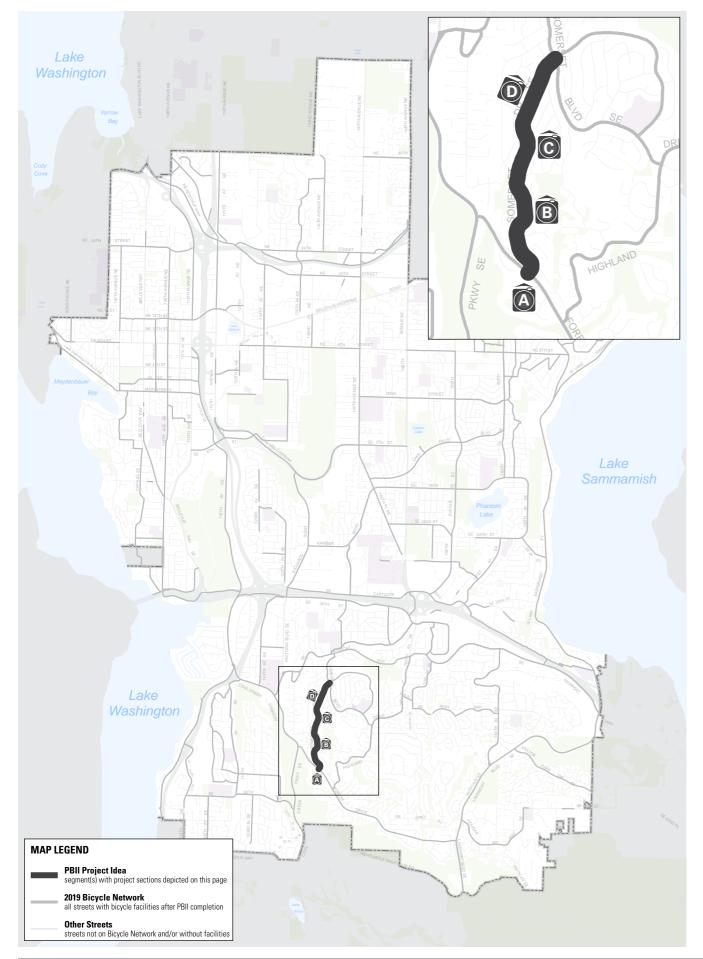
A speed dot is a small circular or oval island located in the center of the road at mid-block locations. It reduces vehicle speeds by narrowing the roadway and redirecting vehicles around the circle.

The effect on vehicle speeds depends on the roadway width, in addition to the size and number of speed dots. They can be used in a series resulting in a raised median effect but includes better driveway access. They can also be landscaped.



Chicane

Chicanes are a series of two to three curb extensions that alternate from one side of the street to the other forming S-shaped curves on what would be an otherwise straight roadway. Slow points are curb extensions that narrow a roadway, sometimes allowing only one car at a time to pass requiring vehicles at both ends to stop or yield before proceeding through.



>>> PROJECT IDEA NB-3: SOMERSET DR BIKEWAY

Bicycle Classification:

Neighborhood Bikeway

Street Classifications:

Local

Traffic Volumes (AAWT):

N/A

Posted Speed Limit:

25 MPH

Existing Bicycle Facilities:

No bicycle facilities;

Existing traffic calming (speed humps)

Major Nearby Destinations:

Forest Hill Neighborhood Park, Somerset Recreation Club, Somerset Elementary School

Bicycle Network Connections:

Forest Dr SE (PBC EW-5), Somerset Blvd SE

Population (¼-mile buffer):

2,982 residents

Employment (¼-mile buffer):

94 jobs

2009 Plan Projects:

None

Typical Street Sections:

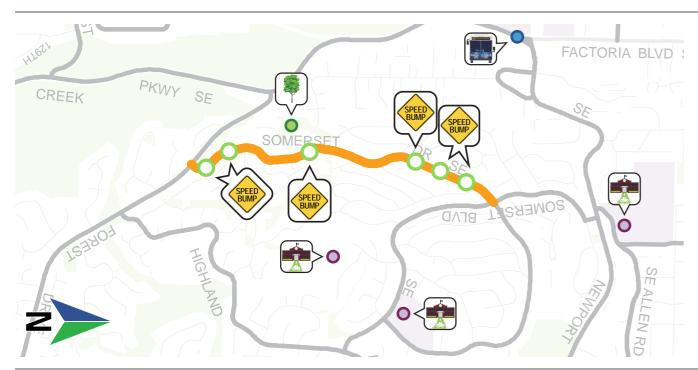








Photo Source: Google Maps Street View



Existing Conditions:

Existing Speed Humps: Six speed humps along corridor including north of Forest Dr SE, north of SE 53rd St, north of SE 49th St, south of 134th Pl SE, north of 134th Pl SE, and south Somerset Pl SE

Opportunities:

Neighborhood Bikeway (1 mile): Forest Dr SE to Somerset Blvd SE

- **Nearby Transit:** Frequent Route 245 at Factoria Blvd SE and SE Newport Way
- Nearby Schools: Tyee Middle School, Somerset Elementary School, Forest Ridge School of the Sacred Heart
- Access to Parks: Improved bicycle connection to Forest Hill Neighborhood Park

Cost Estimates:

Capital: \$45,700

0&M: \$2,300 annually

What are Neighborhood Bikeways?

Neighborhood bikeways—known as "neighborhood greenways" and "bicycle boulevards" in some other cities—would be a new type of bicycle facility for Bellevue if this project idea is implemented. These are streets with low motorized traffic volumes and speeds, designated and designed to give bicycle travel priority.

Neighborhood bikeways would at minimum use signs and pavement markings (e.g., green-backed sharrows) to clearly identify the bike route to all road users. Additionally, traffic calming measures to manage speed and volume would be considered as potential treatments to provide a safe and comfortable bicycling environment for people of all ages and abilities at all points along the route

For this type of bicycle facility, there is no one-size-fits-all approach. National best-practice guidance will be considered together with local context and neighborhood input to determine which traffic calming treatments, if any, are appropriate for each neighborhood bikeway project idea. Further study is required to determine the specific type and location of treatments that would be implemented along this corridor if the project idea is ultimately pursued.



Green-Backed Sharrows

Shared lane pavement markings, also known as sharrows, are bicycle symbols that are placed in the roadway lane to indicate that people in motor vehicles should expect to see and share the lane with people on bicycles. Unlike bicycle lanes, they do not designate a particular part of the roadway for the exclusive use of bicycles.

Green-backed sharrows utilize high-visibility green paint to improve awareness of the presence of people on bicycles, who should use the sharrow to guide where they ride within the lane.



Speed Humps

Speed humps, also known as speed bumps, are used to reduce motor vehicle speeds. A speed hump is a raised area of roadwa pavement approximately 3 inches in height. They are different from the more severe speed humps you may find in a parking lot. A speed hump causes a vehicle to produce a rocking motion creating an uncomfortable sensation for the occupants of speeding vehicles thus encouraging the driver to reduce their speed. Bellevue uses two different designs based on roadway characteristics





Traffic Circle

A traffic circle is a raised circular island located in the center of an intersection. This design requires vehicles to keep right and travel through the intersection in a counterclockwise direction around the island. The shape and size of the traffic circle is determined by the size of the intersection.

Traffic circles can be placed at four-legged and three-legged intersections. Installations of traffic circles can be very effective at reducing the number of vehicle collisions at an intersection.



Speed Dots

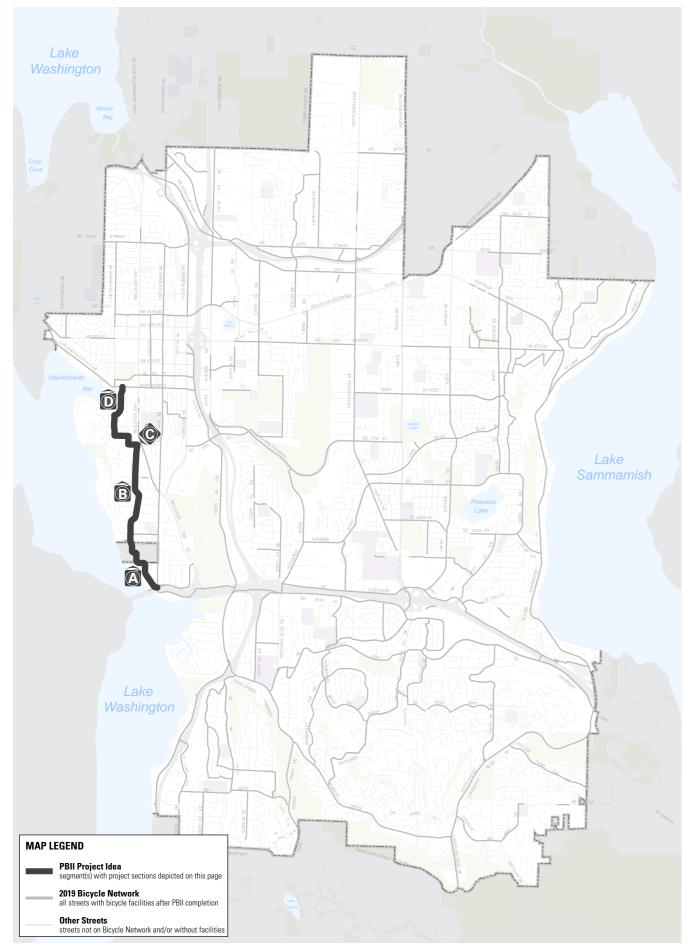
A speed dot is a small circular or oval island located in the center of the road at mid-block locations. It reduces vehicle speeds by narrowing the roadway and redirecting vehicles around the circle.

The effect on vehicle speeds depends on the roadway width, in addition to the size and number of speed dots. They can be used in a series resulting in a raised median effect but includes better driveway access. They can also be landscaped.



Chicane

Chicanes are a series of two to three curb extensions that alternate from one side of the street to the other forming S-shaped curves on what would be an otherwise straight roadway. Slow points are curb extensions that narrow a roadway, sometimes allowing only one car at a time to pass requiring vehicles at both ends to stop or yield before proceeding through.



>>> PROJECT IDEA NB-4: SOUTHWEST BELLEVUE BIKEWAY

Bicycle Classification: Neighborhood Bikeway **Street Classifications:** Collector Arterial, Local

Traffic Volumes (AAWT):

N/A

Posted Speed Limit:

25 MPH

Existing Bicycle Facilities:

No bicycle facilities (predominant); Shared/Wide Outside Lane, Both Sides (SE 5th St to Main St); Portions with existing traffic calming (speed hump, raised crosswalk, chicane)

Major Nearby Destinations:

Enatai Beach Park, Killarney Glen Park, Wildwood Park

Bicycle Network Connections:

I-90 Trail (PBC EW-4: Mountains to Sound Greenway), 108th Ave SE (PBC NS-1), Main St (PBC EW-3: Lake-to-Lake Trail)

Population ($\frac{1}{4}$ -mile buffer):

8,261 residents

Employment (¼-mile buffer):

1,879 jobs

2009 Plan Projects: B-211 (Low)

Typical Street Sections:

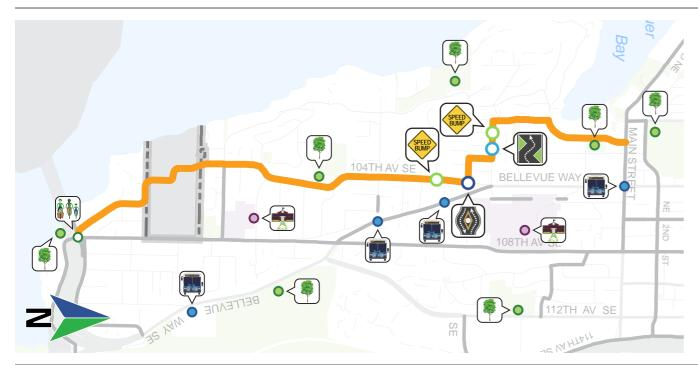








Photo Source: Google Maps Street Vie



Existing Conditions:

- Existing Speed Humps: Speed humps on 104th Ave SE at Cedar Crest Ln and on SE 8th St at 101st Ave SE
- Existing Speed Dot: Speed dot at 104th Ave SE and SE 10th St
- Existing Chicane: Chicane on SE 8th St from 102nd Ave SE to 101st PI SE

Opportunities:

Neighborhood Bikeway (2.5 miles): 106th Ave SE, 104th Ave SE, SE 10th St, 102nd Ave SE, SE 8th St, 100th Ave SE, and 101st Ave SE from 108th Ave SE to Main St

- 🔙 Nearby Transit: South Bellevue Park-and-Ride, frequent Route 550 (along Bellevue Way SE)
- Nearby Schools: Enatai Elementary School, Bellevue High School
- Access to Parks: Improved bicycle connection to Enatai Beach Park, Killarney Glen Park, Wildwood Park
- Nearby Parks: Mercer Slough Nature Park, Chism Beach Park, Surrey Downs Park, Downtown Park
- Regional Trail Connection: Improved north-south connection to I-90 Trail (PBC EW-4)

Cost Estimates: Capital: \$117,700 | **0&M:** \$2,200 annually

What are Neighborhood Bikeways?

Neighborhood bikeways—known as "neighborhood greenways" and "bicycle boulevards" in some other cities—would be a new type of bicycle facility for Bellevue if this project idea is implemented. These are streets with low motorized traffic volumes and speeds, designated and designed to give bicycle travel priority.

Neighborhood bikeways would at minimum use signs and pavement markings (e.g., green-backed sharrows) to clearly identify the bike route to all road users. Additionally, traffic calming measures to manage speed and volume would be considered as potential treatments to provide a safe and comfortable bicycling environment for people of all ages and abilities at all points along the route.

For this type of bicycle facility, there is no one-size-fits-all approach. National best-practice guidance will be considered together wit local context and neighborhood input to determine which traffic calming treatments, if any, are appropriate for each neighborhood bikeway project idea. Further study is required to determine the specific type and location of treatments that would be implemented along this corridor if the project idea is ultimately pursued.



Green-Backed Sharrows


Shared lane pavement markings, also known as sharrows, are bicycle symbols that are placed in the roadway lane to indicate that people in motor vehicles should expect to see and share the lane with people on bicycles. Unlike bicycle lanes, they do not designate a particular part of the roadway for the exclusive use of bicycles.

Green-backed sharrows utilize high-visibility green paint to improve awareness of the presence of people on bicycles, who should use the sharrow to guide where they ride within the lane



Speed Humps

Speed humps, also known as speed bumps, are used to reduce motor vehicle speeds. A speed hump is a raised area of roadway pavement approximately 3 inches in height. They are different from the more severe speed humps you may find in a parking lot. A speed hump causes a vehicle to produce a rocking motion, creating an uncomfortable sensation for the occupants of speeding vehicles thus encouraging the driver to reduce their speed. Bellevue uses two different designs based on roadway characteristics.





Traffic Circle

A traffic circle is a raised circular island located in the center of an intersection. This design requires vehicles to keep right and travel through the intersection in a counterclockwise direction around the island. The shape and size of the traffic circle is determined by the size of the intersection.

Traffic circles can be placed at four-legged and three-legged intersections. Installations of traffic circles can be very effective at reducing the number of vehicle collisions at an intersection.



Speed Dots

A speed dot is a small circular or oval island located in the center of the road at mid-block locations. It reduces vehicle speeds by narrowing the roadway and redirecting vehicles around the circle.

The effect on vehicle speeds depends on the roadway width, in addition to the size and number of speed dots. They can be used in a series resulting in a raised median effect but includes better driveway access. They can also be landscaped.



Chicane

Chicanes are a series of two to three curb extensions that alternate from one side of the street to the other forming S-shaped curves on what would be an otherwise straight roadway. Slow points are curb extensions that narrow a roadway, sometimes allowing only one car at a time to pass requiring vehicles at both ends to stop or yield before proceeding through.