Northeast Spring Boulevard

116th Ave NE to 124th Ave NE

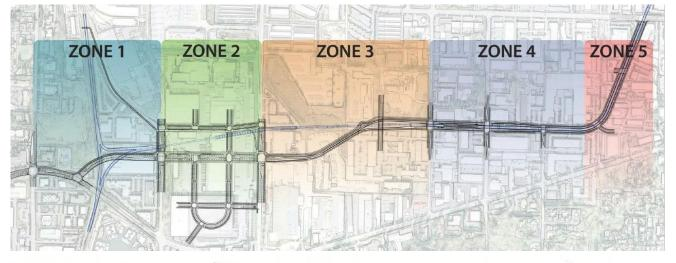
CIP Plan Nos PW-R-172 and PW-R-173
Steve Costa and Rick Logwood
June 11, 2015





Outline

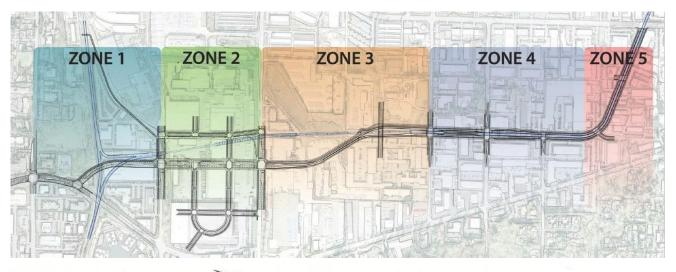
- BelRed Vision
- NE Spring Boulevard
 - Zone 1A (city project)
 - Zone 1B (GCCM)
 - Zone 2
- Budget & Schedule
- Moving Forward: Next Steps





BelRed Vision

"To develop a sustainable urban development pattern that dramatically reshapes the future of Bel-Red, while allowing the area to transition gracefully from its past."





NE Spring Boulevard + East Link

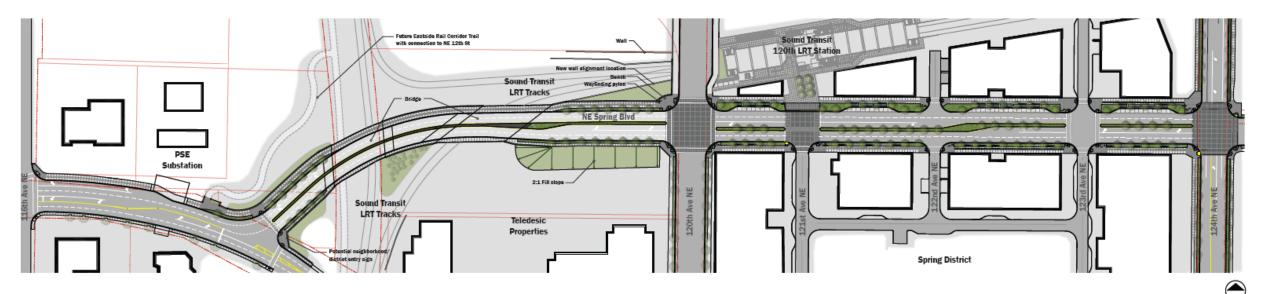
2009	Adoption of BelRed zoning and code ordinance			
2009	Memorandum of Understanding (MOU) with Sound Transit			
2010	Council Presentation (Oct)			
2010	Public Open House (Nov)			
2011	Public Open House (Feb)			
2013	Adoption of East Link preferred alignment			
2013	Preliminary design of NE Spring Boulevard (Zones 1 and 2)			
2014	Council presentations (Mar, Jun)			
2014	Council adoption of 2015-2021 CIP			
2015	June 24 Open House (June 24)			





NE Spring Boulevard (Zones 1 + 2)

Spring Boulevard Corridor









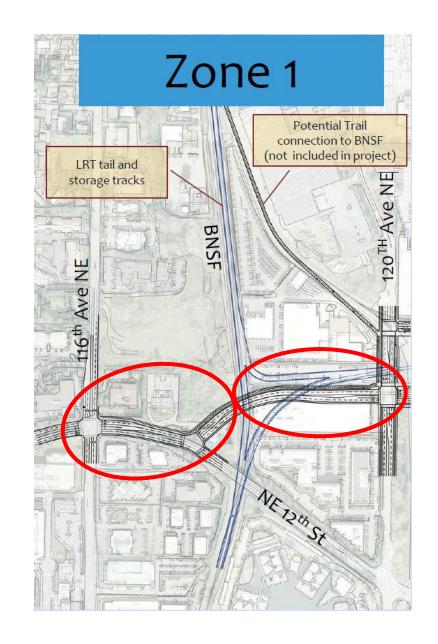


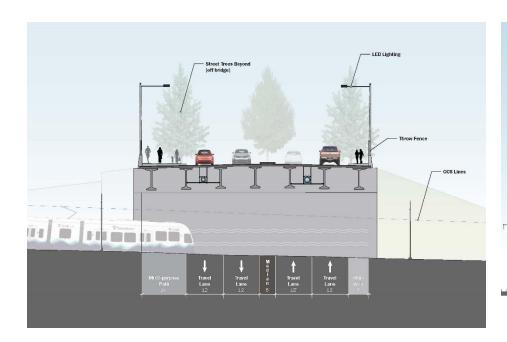


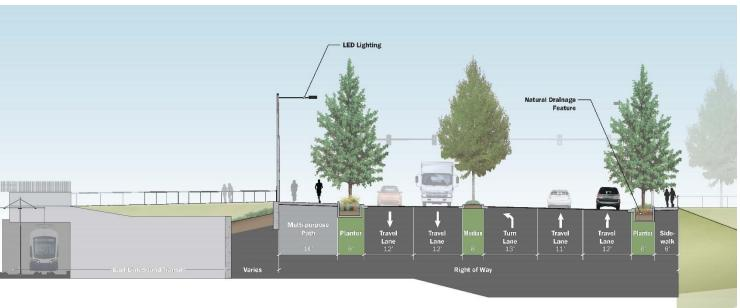


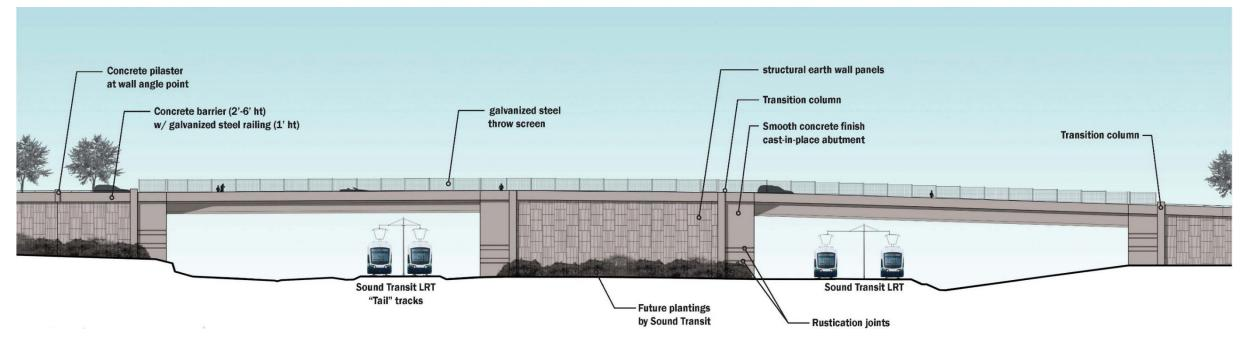
NE Spring Boulevard (Zone 1)

- Two travel lanes in each direction with new intersection at NE 12th Street
- Bridge crossings over the Eastside Rail Corridor and East Link
- Multipurpose path along the north side
- Gateway treatment, new concrete road, urban design features
- Funded for design, ROW and construction



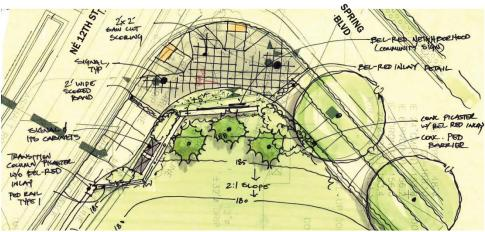


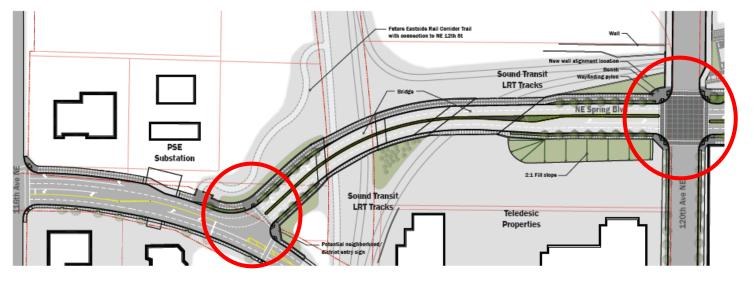




NE Spring Boulevard (Zone 1)

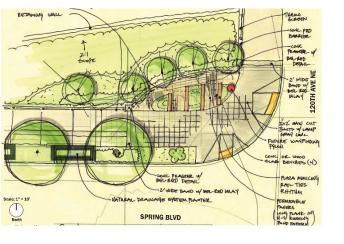








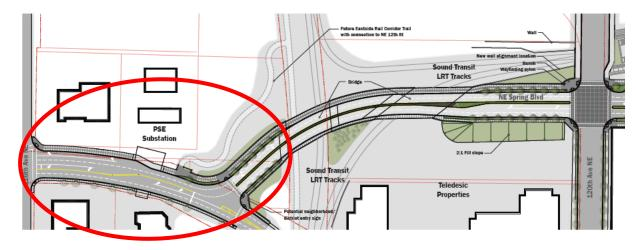




NE Spring Boulevard (Zone 1A)

- Constructed by City of Bellevue after Zone 1B is complete
- FHWA
- ROW acquisitions
- \$8.9 million construction estimate (based on 60pct design)

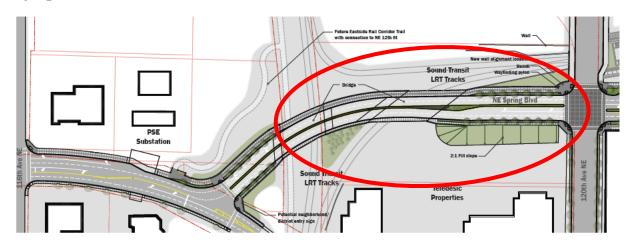
Spring Boulevard Corridor





NE Spring Boulevard (Zone 1B)

Spring Boulevard Corridor



- Constructed by Sound Transit
 GCCM concurrent with East Link
- FHWA + FTA
- ROW acquisitions
- \$13.6 million construction estimate (based on 60pct design)



NE Spring Boulevard (Zone 1B)

Construction of NE Spring Blvd relative to other projects		Teledesic Site Development			
		Before	During	After	
Sound Transit	Before	Case A (base)	Case F (not feasible)		
	During	Case B			
	After	Case C	Case D	Case E	

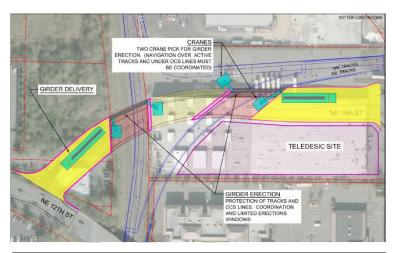
Case A: NE Spring Blvd constructed before Sound Transit and Teledesic redevelopment

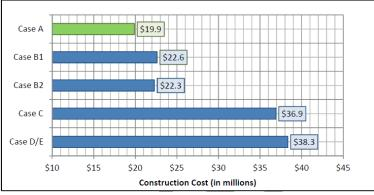
Case B: NE Spring Blvd constructed concurrently with Sound Transit, before Teledesic redevelopment

Case C: NE Spring Blvd constructed after Sound Transit, before Teledesic redevelopment

Case D&E: NE Spring Blvd constructed after Sound Transit, either during or after Teledesic redevelopment

Case F: NE Spring Blvd constructed before or after Sound Transit, during Teledesic work



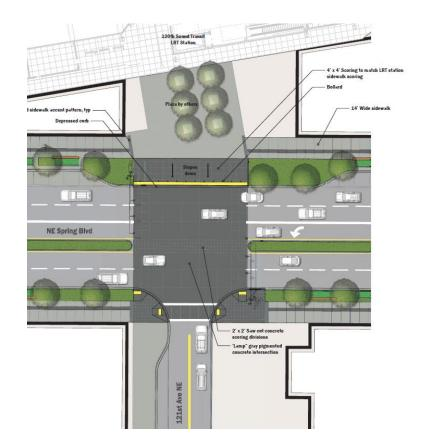


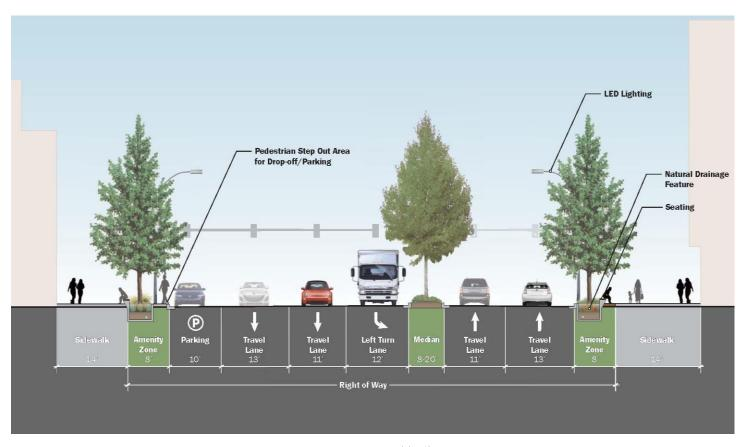


NE Spring Boulevard (Zone 2)

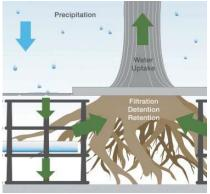
- Two travel lanes in each direction with left turn pockets
- Parking space or a drop-off zone along the north side of the roadway
- Wider sidewalks separated from the roadway with landscaped buffers
- East Link light rail station directly north
- Funded for design only

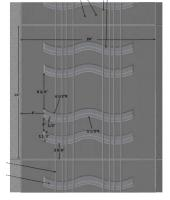






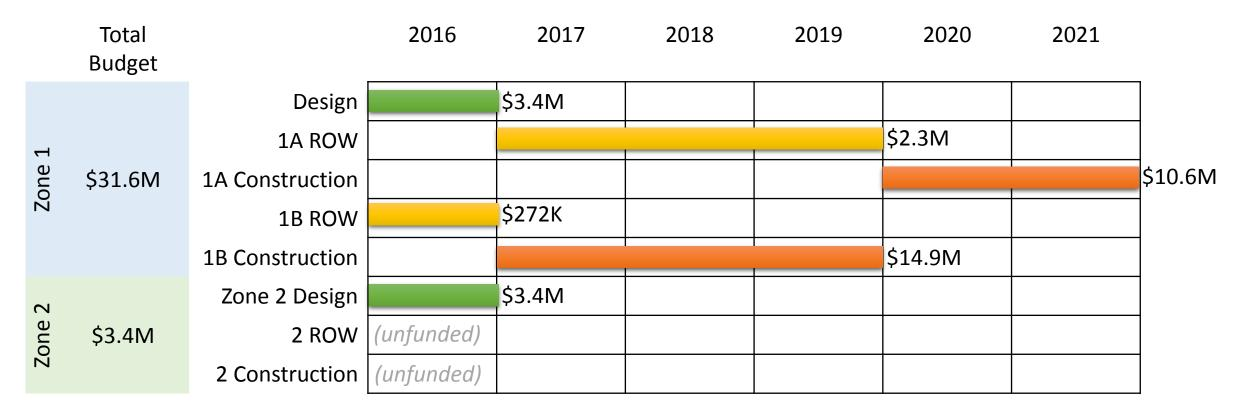








Budget & Schedule





Next steps

- Submittals
 - 90pct October 2015
 - 100pct March 016
- NEPA/SEPA 2015
- Public Open House June 24 Bellevue City Hall, 4:30-7 p.m.

Contacts: Steve Costa (Zone 1) Rick Logwood (Zone 2)



