NEIGHBORHOOD LEVY PROJECT



Neighborhood Congestion Reduction Levy Program

Transportation Commission Update

January 25, 2018

Chris Long, Traffic Engineering Manager | Olivia Aikala, Traffic Engineer

Tonight's Presentation

- 1. Program overview
- 2. Present scored project list Tier 1
- 3. Present recommended project list for 2018
 - ➤ Motion for approval: Staff seeks Commission support of the recommended project list for 2018



Program Development Steps

- ✓ October 26th: Review scoring criteria
- ✓ November 9th: Finalize scoring criteria
- January 25th: Approve recommended project list for 2018
- Spring/Summer 2018: Develop recommended project list for funding in the 2019/2020 biennium



Neighborhood Congestion Reduction Program

- (Per Ordinance 6304) Projects to address and ease congestion for motor vehicles within, near and/or connecting neighborhoods to services to improve access and mobility.
- Small to medium sized near-term projects
- Program covers:
 - Traffic studies
 - Outreach
 - Preliminary and final design
 - Construction





Project Prioritization Framework Revisions

- Staff addressed two revisions suggested by the Commission:
 - Applying the pass/fail criteria prior to Tier 1 scoring
 - Level-of-Service
 scoring done relative
 to Mobility
 Management Area Wide Standard

Tier 0: Pass/Fail Criteria

	Pass/Fail - does addressing congestion require redevelopment or a future outside-led project?	
Pass	Candidates whose congestion mitigation can be implemented without significant outside involvement	
Fail	Mitigating congestion would require redevelopment or a future outside-led project	

Tier 1: Evaluation Prior to Traffic Study

A. Existing Vehicle Level of Service (80 pt. maximum)

For intersections, vehicle level-of-service will be used. For corridors, travel times informed by the multi-modal level-of-service guidelines will be used. See scoring tables below.

Table 1: Tier 1 Intersection Scoring Table

NEED				
LOS A, B, C v/c better than 15% of MMA Areawide Standard	LOS D v/c btw 15% & 5% of MMA Areawide Standard	LOS E, F v/c within 5% or exceeds MMA Areawide Standard		
Low	Medium	High		
0	40	80		

Source: 2017 Transportation Facilities Plan (TFP) – modified

Table 2: Tier 1 Corridor Scoring Table

NEED			
The corridor LOS is above the recommended*	The corridor LOS is within the recommended*	The corridor LOS is currently below the recommended*	
Low	Medium	High	
0	40	80	

*Reference Level-of-Service in Bellevue Toward a Multimodal Approach to Mobility (Chapter 5)



Scoring Criteria Summary – Tier 1 & Tier 2

Tier 1

Evaluation of projects based on "NEED"

for improvements

Tier 2

Evaluation of projects based on

"BENEFIT"

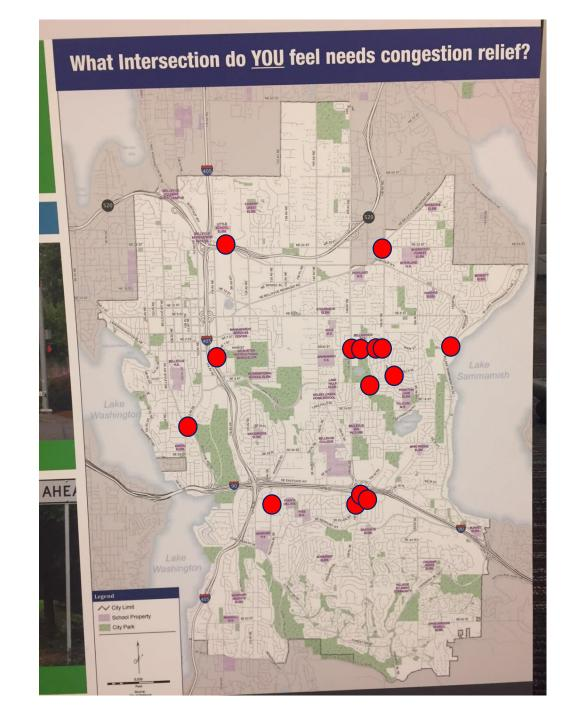
of improvements



Creation of Project List

- Resident comments from 2016 levy outreach
- Comprehensive Transportation
 Project List (including the TFP)
- Locations in the 2017 Concurrency Report that exceed max LOS for Mobility Management Areas (MMA)
- Staff recommendations from past resident inquiries





2018 Recommended Projects

ANALYSIS

Fund the nine (1-9)
 traffic analysis
 contracts informed
 by the Tier 1 scored
 project list

DESIGN

- Intersection
 Improvements at
 Newport Way/164th
 Ave NE, and 112th
 Ave NE/NE 24th
 Street
- Intersection
 Improvements on
 150th Ave SE

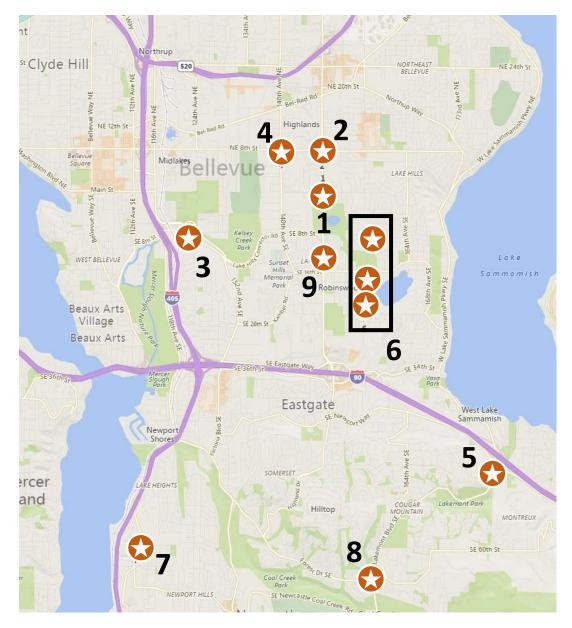
CONSTRUCTION

Intersection
 Improvements at
 Newport Way/164th
 Ave NE, and 112th
 Ave NE/NE 24th
 Street



2018 Traffic Analysis Projects

- Main St/148th Ave & Kelsey Creek Plaza access
- 2. 148th Ave NE/NE 8th St
- 3. SE 8th St/Lake Hills Connector
- 4. NE 8th St/140th Ave NE
- 5. Newport Wy/Lakemont Blvd
- 6. 156th Ave SE @ Lake Hills Blvd, SE 16th St & SE 24th St
- 7. Lk Washington Blvd/SE 60th St
- 8. Lakemont Blvd/Forest Dr
- 9. 148th Ave NE/Lk Hills Blvd

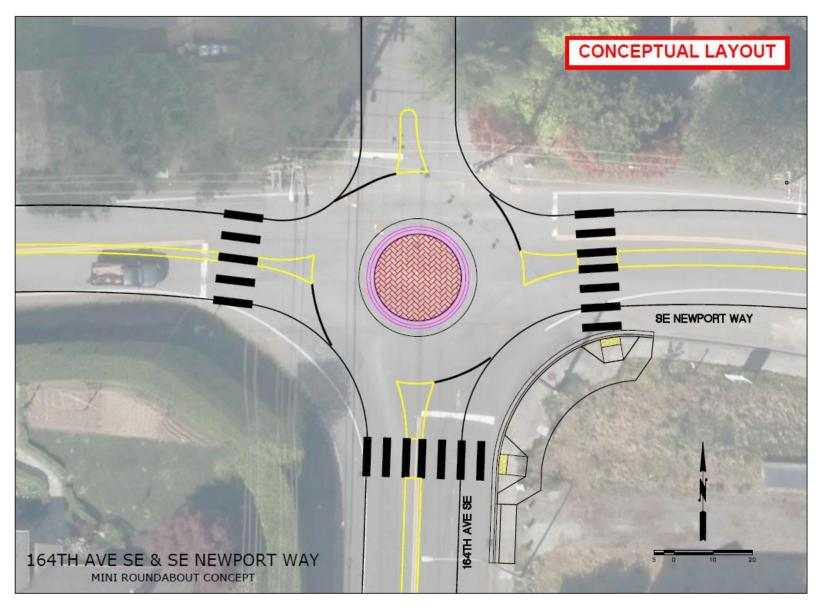




Design & Construction: 164th Ave SE/Newport Wy

Mini roundabout

PM peak congestion





Design and Construction: 112th Ave NE/NE 24th St

- Meets traffic signal warrants
- Design and construction of an intersection treatment

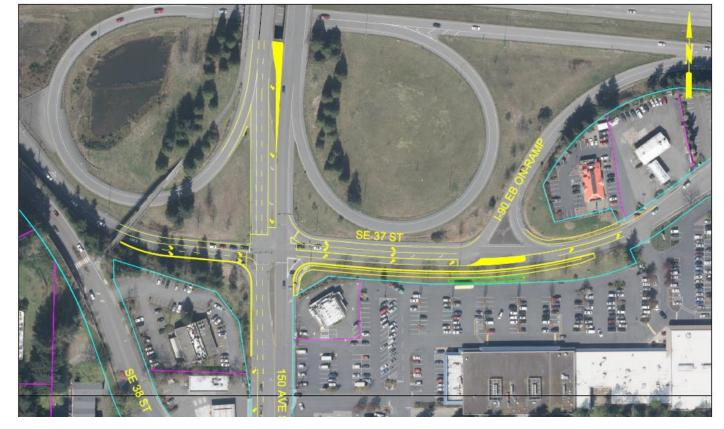




Final Design: 150th Ave SE @ Newport Wy & SE 37th St

- Complete 100% design
- Currently contract covers design to 60%







Questions





Commission Action

Staff seeks Commission support of the recommended project list for 2018



NEIGHBORHOOD LEVY PROJECT



Levy Program website:

http://www.bellevuewa.gov/TransportationLevy

Chris Long, Traffic Engineering Manager clong@bellevuewa.gov 425-452-6013

Olivia Aikala, Traffic Engineer oaikala@bellevuewa.gov 425-452-4491