NEIGHBORHOOD SAFETY, CONNECTIVITY AND CONGESTION LEVY



Program Overview and **Project Update**

Dave Berg | Transportation Department Director Marie Jensen | Levy Co-Manager John Murphy | Levy Co-Manager Chris Long | Neighborhood Congestion Reduction Program Manager Transportation Department

Feb. 26, 2018

Agenda

- Background
- Levy funding & projects
- Project selection process
- Levy communications
- Q&A

Purpose of tonight's presentation is for information only; no action or direction is sought

Levy Background

- Voter-approved in 2016 (54% of vote)
- 20-year levy on property value
- 40+ projects in 2017-2018
- Council affirmed project list in February 2017
- Helps to do more of what we already do

Levy Background-key dates

2016:

- Transportation
 Commission and
 - Council explore funding mechanisms to deliver backlog neighborhood safety projects (spring/fall)
- Council authorizes ballot measure (July)
- Voters approve ballot measure (November)

2017:

- Council authorizes levy spending (March)
- Design of projects starts (March)
- First project kicks-off (July)
- First project complete (August)

2018:

- Transportation
 Commission approves
 Neighborhood
 Congestion Reduction
 Program workplan
 (January)
- Many projects in construction (summer)



Neighborhood Safety, Connectivity and Congestion Levy

\$7.4 million/year

20 year Levy

(Source: property tax: \$0.150 per \$1,000 of assessed value)

Neighborhood Congestion Reduction Program—new program \$2 million/year (PW-R-198) Safety and Connectivity Projects—supports backlog of safety, sidewalk, bike, ITS, and maintenance projects \$5.4 million/year (PW-R-199)

Project categories and annual levy funding allocation



Neighborhood Congestion Reduction \$2,000,000/yr



Sidewalk and Trail Maintenance





Neighborhood Safety

\$2,250,000/yr



Safety and Traffic Management Technology

\$500,000/yr



Bicycle Facilities

\$900,000/yr



New Sidewalks, Trails and Paths

\$1,125,000/yr

Neighborhood Safety, Connectivity and Congestion Levy

Sources of projects



New program; new evaluation criteria



Backlog of neighborhood traffic, crosswalk, traffic safety projects (M-2, M-7, M-20, R-46)



Bicycle Rapid Implementation Program (BRIP), Ped/bike access improvements (W/B-56) Maintenance work plan, major maintenance



backlog (M-19)



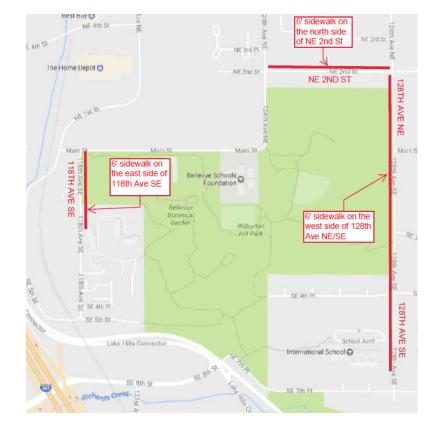
Smart Mobility Plan



Neighborhood Sidewalk Program backlog (W/B-76)

Opportunity Projects

- Grant match
- Private development
- School district collaboration



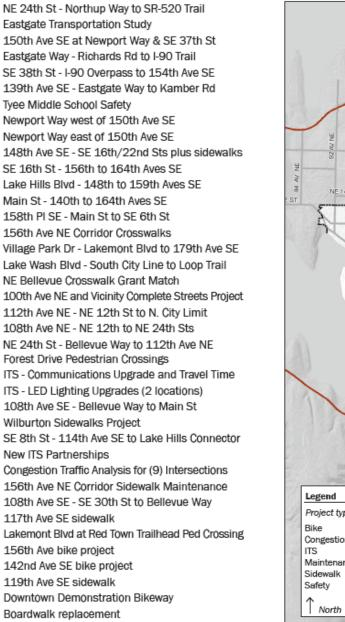
Wilburton Area Sidewalk Project: partnerships and collaboration

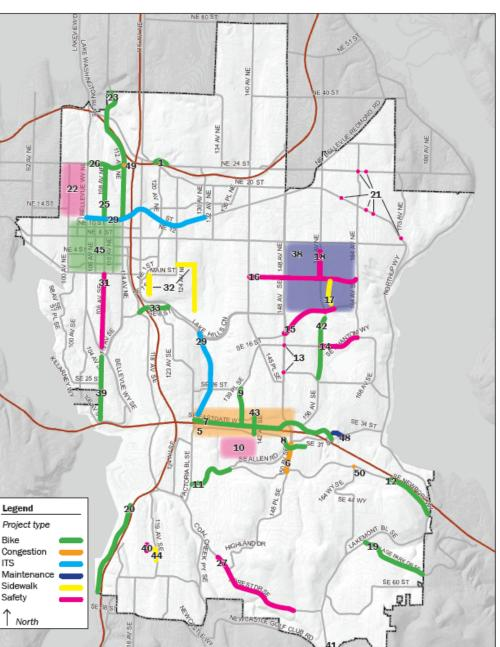
2017-2018 Projects

- 2017 focus on design
- 2018 focus on construction
- Package projects
 - Save money
 - Reduce impact

Current Phase	# Of Projects
Concept	14
Planning	4
30% Design	0
60% Design	9
90/100% Design	7
Construction	3
Complete	4







Citywide projects: #28 (ITS), #35 (ITS), #36 (Congestion) , #46 (Maintenance), #47 (Bike)

Last updated: 2/21/18

5

6

7

8

9

10

11

12

13

14

15

16

17

18

21

22

23

25

27

28

32

33

35

36

38

39

40

41

42

43

44

45

46

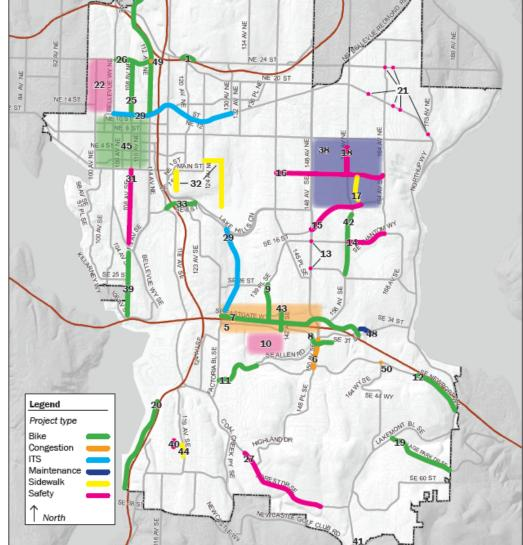
47

48

49

50

NE 24th St - Northup Way to SR-520 Trail Eastgate Transportation Study 150th Ave SE at Newport Way & SE 37th St Eastgate Way - Richards Rd to I-90 Trail SE 38th St - I-90 Overpass to 154th Ave SE 139th Ave SE - Eastgate Way to Kamber Rd Tyee Middle School Safety Newport Way west of 150th Ave SE Newport Way east of 150th Ave SE 148th Ave SE - SE 16th/22nd Sts plus sidewalks SE 16th St - 156th to 164th Aves SE Lake Hills Blvd - 148th to 159th Aves SE Main St - 140th to 164th Aves SE 158th PI SE - Main St to SE 6th St 156th Ave NE Corridor Crosswalks 19 🔵 Village Park Dr - Lakemont Blvd to 179th Ave SE 20 🔵 Lake Wash Blvd - South City Line to Loop Trail NE Bellevue Crosswalk Grant Match 100th Ave NE and Vicinity Complete Streets Project 112th Ave NE - NE 12th St to N. City Limit 108th Ave NE - NE 12th to NE 24th Sts 26 🔵 NE 24th St - Bellevue Way to 112th Ave NE Forest Drive Pedestrian Crossings ITS - Communications Upgrade and Travel Time 29 🔵 ITS - LED Lighting Upgrades (2 locations) 31 108th Ave SE - Bellevue Way to Main St Wilburton Sidewalks Project SE 8th St - 114th Ave SE to Lake Hills Connector New ITS Partnerships Congestion Traffic Analysis for (9) Intersections 156th Ave NE Corridor Sidewalk Maintenance 108th Ave SE - SE 30th St to Bellevue Way 117th Ave SE sidewalk Lakemont Blvd at Red Town Trailhead Ped Crossing 156th Ave bike project 142nd Ave SE bike project 119th Ave SE sidewalk Downtown Demonstration Bikeway Boardwalk replacement Bike counters SE 35th PI Interim Walkway



1551

Citywide projects: #28 (ITS), #35 (ITS), #36 (Congestion) , #46 (Maintenance), #47 (Bike)

COMPLETE

Last updated: 2/21/18

Neighborhood Safety, Connectivity and Congestion Levy

NE 24th St/112th Ave NE Traffic Signal

Newport Way/164th Ave SE Mini Roundabout

5

6

7

8

9

10

11

12

13

14

15

16

17

18

19

20

21

22

23

25

26

27

28

29

32

33

35

36

39

40

41

42

43

44

45

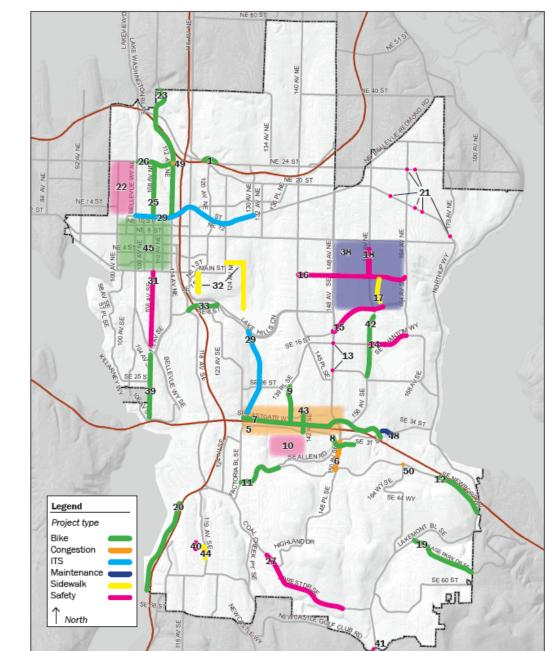
46

47

48

NE 24th St - Northup Way to SR-520 Trail Eastgate Transportation Study 150th Ave SE at Newport Way & SE 37th St Eastgate Way - Richards Rd to I-90 Trail SE 38th St - I-90 Overpass to 154th Ave SE 139th Ave SE - Eastgate Way to Kamber Rd Tyee Middle School Safety Newport Way west of 150th Ave SE Newport Way east of 150th Ave SE 148th Ave SE - SE 16th/22nd Sts plus sidewalks SE 16th St - 156th to 164th Aves SE Lake Hills Blvd - 148th to 159th Aves SE Main St - 140th to 164th Aves SE 158th PI SE - Main St to SE 6th St 156th Ave NE Corridor Crosswalks Village Park Dr - Lakemont Blvd to 179th Ave SE Lake Wash Blvd - South City Line to Loop Trail NE Bellevue Crosswalk Grant Match 100th Ave NE and Vicinity Complete Streets Project 112th Ave NE - NE 12th St to N. City Limit 108th Ave NE - NE 12th to NE 24th Sts NE 24th St - Bellevue Way to 112th Ave NE Forest Drive Pedestrian Crossings ITS - Communications Upgrade and Travel Time ITS - LED Lighting Upgrades (2 locations) 31 0 108th Ave SE - Bellevue Way to Main St Wilburton Sidewalks Project SE 8th St - 114th Ave SE to Lake Hills Connector New ITS Partnerships Congestion Traffic Analysis for (9) Intersections 38 🦲 156th Ave NE Corridor Sidewalk Maintenance 108th Ave SE - SE 30th St to Bellevue Way 117th Ave SE sidewalk Lakemont Blvd at Red Town Trailhead Ped Crossing 156th Ave bike project 142nd Ave SE bike project 119th Ave SE sidewalk Downtown Demonstration Bikeway Boardwalk replacement Bike counters SE 35th PI Interim Walkway

- 49 NE 24th St/112th Ave NE Traffic Signal
- 50 Newport Way/164th Ave SE Mini Roundabout



Citywide projects: #28 (ITS), #35 (ITS), #36 (Congestion) , #46 (Maintenance), #47 (Bike) IN CONSTRUCTION

Last updated: 2/21/18

6

7

10

11

12

13

14

15

16

17

18

19

20

21

22

23

26

27

28

29

33

35

36

38

39

40

41

45

46

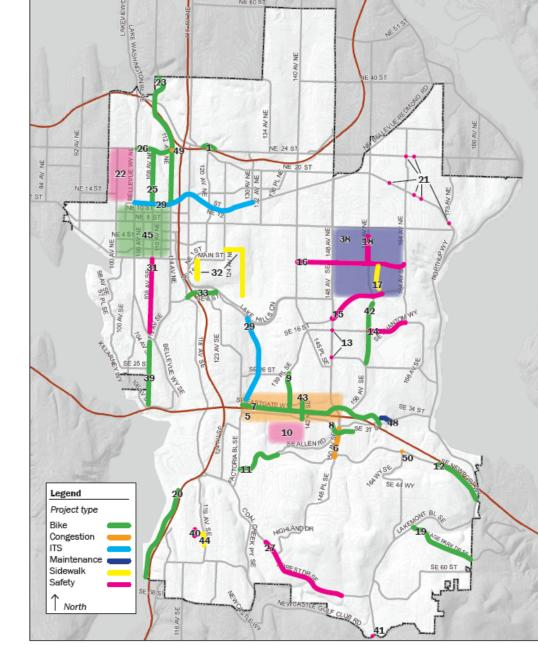
47

48

49

NE 24th St - Northup Way to SR-520 Trail 1 Eastgate Transportation Study 150th Ave SE at Newport Way & SE 37th St Eastgate Way - Richards Rd to I-90 Trail 8 🔵 SE 38th St - I-90 Overpass to 154th Ave SE 9 🔘 139th Ave SE - Eastgate Way to Kamber Rd Tyee Middle School Safety Newport Way west of 150th Ave SE Newport Way east of 150th Ave SE 148th Ave SE - SE 16th/22nd Sts plus sidewalks SE 16th St - 156th to 164th Aves SE Lake Hills Blvd - 148th to 159th Aves SE Main St - 140th to 164th Aves SE 158th PI SE - Main St to SE 6th St 156th Ave NE Corridor Crosswalks Village Park Dr - Lakemont Blvd to 179th Ave SE Lake Wash Blvd - South City Line to Loop Trail NE Bellevue Crosswalk Grant Match 100th Ave NE and Vicinity Complete Streets Project 112th Ave NE - NE 12th St to N. City Limit 25 108th Ave NE - NE 12th to NE 24th Sts NE 24th St - Bellevue Way to 112th Ave NE Forest Drive Pedestrian Crossings ITS - Communications Upgrade and Travel Time ITS - LED Lighting Upgrades (2 locations) 31 108th Ave SE - Bellevue Way to Main St 32 Wilburton Sidewalks Project SE 8th St - 114th Ave SE to Lake Hills Connector New ITS Partnerships Congestion Traffic Analysis for (9) Intersections 156th Ave NE Corridor Sidewalk Maintenance 108th Ave SE - SE 30th St to Bellevue Way 117th Ave SE sidewalk Lakemont Blvd at Red Town Trailhead Ped Crossing 42 156th Ave bike project 43 142nd Ave SE bike project 44 119th Ave SE sidewalk Downtown Demonstration Bikeway Boardwalk replacement Bike counters SE 35th PI Interim Walkway NE 24th St/112th Ave NE Traffic Signal

50 Newport Way/164th Ave SE Mini Roundabout



Citywide projects: #28 (ITS), #35 (ITS), #36 (Congestion) , #46 (Maintenance), #47 (Bike)

• DESIGN 90/100% COMPLETE

Last updated: 2/21/18





Identifying levy-funded projects for 2019-2020

- Process similar to 2017-2018 project selection
 - Project identification starting now
- Will look to existing programs for project needs
- Staff-recommended list to be presented to Transportation Commission
- Transportation Commission affirmed list presented to City Council in summer 2018

Neighborhood Congestion

- Dedicated funding from levy
- Transportation Commission recently developed evaluation criteria
- 2017 projects targeted work in Eastgate

Neighborhood Congestion Reduction Program—creation of project list



- Resident comments from 2016 levy outreach
- Comprehensive Transportation Project List (including the Transportation Facilities Plan)
- Staff recommendations from past resident inquiries

Neighborhood Congestion Reduction Program—scoring criteria summary



<u>Tier 1</u> Evaluation of projects based on "NEED" for improvements <u>Tier 2</u> Evaluation of projects based on "BENEFIT" of improvements

Neighborhood Congestion Reduction Program-2018 Recommended Projects



Congestion Reduction

ANALYSIS	DESIGN	CONSTRUCTION
 Fund the nine (1-9) traffic analysis contracts informed by the Tier 1 scored project list 	 Intersection Improvements at Newport Way/164th Ave NE, and 112th Ave NE/NE 24th Street 	 Intersection Improvements at Newport Way/164th Ave NE, and 112th Ave NE/NE 24th Street
	 Intersection Improvements on I 50th Ave SE 	

Levy Communications



Upcoming Safe Routes to School Improvements for Bellevue High School



The City of Bellevue has heard concerns from residents about the safety of students walking to and from Bellevue High School. In order to heighten motorists' awareness of the number of people walking in the area around the school arrival and dismissial times, "20 MPH WHEN FLASHING" signs and yellow beacons will soon be installed on two streets next to Bellevue High School.

School zone signs and beacons will be installed on 108th Are SE and on SE Wolverine Way. In addition, beacons will be installed on 108th Are SE the are the intersections of five side streets. These beacons will notify motorists who enter the 108th Are SE school zone when the 20 mph speed limit is active and enforceable (See the map on back). When the beacons are not flashing, the speed limit will remain 25 mph on these street.

Flashing yellow beacons are some of the most effective ways to reduce the speed of traffic near schools. On school days, the lights will flash 40 minutes in the morning and 40 minutes in the afternoon to notify motoxists that students may be walking in the zea.

We anticipate the installation of these signs to be complete by the end of September. During construction, please use caution and obey all traffic control signing in the area. Once the beacons are installed and operational, additional police enforcement will follow. Fines are double in school zones when the beacons are flashing.

This project is fully funded by the 2016 voter-approved Neighborhood Safety, Connectivity, and Congestion levy. More information can be found at: www.bellevuewa.gov/transportationlevy.

For more Information, contact: Rebecca Rodni, Neighborhood Traffic Safety Services Project Manager at rrodni@bellevuewa.gov or (425) 452-6160









bellevuewa.gov/transportationlevy

Levy Communications

- Public engagement (e.g. open houses)
- Annual Accountability Report
- Interactive map (story board)
- Program fact sheet







City of Bellevue invites you to review potential design changes on 100th Ave NE between NE 24th St and NE 10th St, along with priority side streets, intended to make it easier and more comfortable to walk, bike, take transit, and drive.

Chinese interpreters will be available.



FOR MORE INFORMATION: www.bellevuewa.gov/100thavecompletestreets

Summary

- 2018 will be a busy construction year
- Project list through 2020 developed by mid-2018
- List will be shared with Council in summer 2018

Purpose of tonight's presentation is for information only; no action or direction is sought

Summary

- Website is a great source for project information bellevuewa.gov/transportationlevy
- Or contact staff:
 - Marie Jensen, 425-452-2064, mjensen@bellevuewa.gov
 - John Murphy, 425-452-6967, jmurphy@bellevuewa.gov
 - Chris Long, 425-452-6013, clong@bellevuewa.gov

Purpose of tonight's presentation is for information only; no action or direction is sought